AD.31



# Allocations and Designations Plan 8fU2hinfrastructure Delivery Plan

December 2020



# Contents

| 1              | Introduction   | 5  |  |  |
|----------------|--|----|--|--|
| Wł             | hat is this document and why is it needed?                   | 5  |  |  |
| Wł             | hy plan for infrastructure?                                  | 5  |  |  |
| Wł             | hat is infrastructure?                                       | 6  |  |  |
| Me             | ethodology and Governance                                    | 7  |  |  |
| Str            | ructure of this document                                     | 9  |  |  |
| Mc             | onitoring and review   | 10 |  |  |
| 2              | Context  | 12 |  |  |
| Na             | ational Planning Policy Framework                            | 12 |  |  |
| Pla            | anning Practice Guidance                                     | 12 |  |  |
| Pla            | anning Obligations   | 13 |  |  |
| Со             | ommunity Infrastructure Levy                                 | 14 |  |  |
| Lo             | cal Context and Planning Policy                              | 16 |  |  |
| Fu             | nding mechanisms   | 18 |  |  |
| 3              | Strategic Developments                                       | 19 |  |  |
| Inte           | ernational Advanced Manufacturing Park                       | 19 |  |  |
| Riv            | verside  | 21 |  |  |
| So             | outh Sunderland Growth Area                                  | 23 |  |  |
| Wa             | ashington Meadows  | 25 |  |  |
| 4              | Physical Infrastructure                                      | 28 |  |  |
| Tra            | ansport Overview   | 28 |  |  |
| Th             | e Road Network   | 30 |  |  |
| •              | A19 Testo's junction in South Tyneside                       | 34 |  |  |
| •              | A19 Downhill Lane junction near the boundary with Sunderland | 34 |  |  |
| •              | A19 / A690 Doxford Park junction interim scheme              | 34 |  |  |
| Bu             | ISES   | 35 |  |  |
| Th             | e Metro and Rail Network                                     |    |  |  |
| Wa             | alking and Cycling   | 45 |  |  |
| Th             | e Port of Sunderland   | 48 |  |  |
| En             | iergy  | 49 |  |  |
| Communications |  |    |  |  |
| Wa             | Water Supply and Waste Water                                 |    |  |  |

| 5 Social Infrastructure   | 60 |  |  |
|---|----|--|--|
| Education Overview  | 60 |  |  |
| Special Education   | 60 |  |  |
| Primary Education   | 62 |  |  |
| Secondary Education   | 66 |  |  |
| Tertiary Education  | 68 |  |  |
| Healthcare  | 69 |  |  |
| Emergency Services  | 73 |  |  |
| Cemeteries and Crematoria   | 76 |  |  |
| Indoor Sports Facilities  | 77 |  |  |
| Community Centres   | 78 |  |  |
| Libraries   | 79 |  |  |
| Cultural Facilities   | 81 |  |  |
| 6 Environmental Infrastructure  | 86 |  |  |
| Green Infrastructure  | 86 |  |  |
| Biodiversity  | 88 |  |  |
| Sport and Recreation  | 91 |  |  |
| Flood Risk  | 92 |  |  |
| The Coast and Marine Environment  | 94 |  |  |
| 7 Infrastructure Schedule   | 96 |  |  |
| Appendix 1: International Advanced Manufacturing Park (IAMP) Infrastructure |    |  |  |
| Schedule  |    |  |  |
| Appendix 2: South Sunderland Growth Area12                                  |    |  |  |
| Appendix 3: Infrastructure Stakeholders127                                  |    |  |  |

# List of Figures

| Figure 2.1 Policy SP1 Sustainable Development Strategy to deliver economic growth and sustainable          |
|--|
| patterns of development (Source: Sunderland City Council CSDP January 2020) 17                             |
| Figure 3.1: IAMP Boundary (Source: AAP Document, 2017)   |
| Figure 3.2: Riverside Boundary (Source: Riverside Sunderland Supplementary Planning Document)              |
| Figure 3.3: South Sunderland Growth Area (Source: SSGA Supplementary Planning Document, June 2020) 23      |
| Figure 3.4: Land East of Washington (Source: Land East of Washington SPD Scoping Report (December          |
| 2020)  |
| Figure 4.1: Map Showing the Highway, Metro and Rail Network Across Sunderland (Source: SCC)                |
| Figure 4.2: Map of the existing Metro Network (Source: Metro and Local Rail Strategy, 2016)                |
| Figure 4.3: Indicative Future Metro & Local Rail Network   |
| Figure 4.4: Draft A&D Plan Safeguarded Stations and Park & Ride Schemes                                    |
| Figure 4.5: Gas Distribution Network in Sunderland (Source: Northern Gas Networks 2020)                    |
| Figure 5.1: Map of Existing Special Schools in Sunderland (Source: SCC, 2020)                              |
| Figure 5.2: Map of Existing Primary Schools in Sunderland (Source: SCC, 2020)                              |
| Figure 5.3: Map of Existing Secondary Schools in Sunderland (Source: SCC, 2020)                            |
| Figure 5.4: Total number of GP Practices in Sunderland and patient list population size (Source: CCG 2020) |
| Figure 6.1: Greenspace Provision by Primary Use  |
| Figure 6.2: Total number of pitches in Sunderland available for community use (Source: Playing Pitch Plan  |
| 2018)  |
| Figure 7.1: Summary of infrastructure needs (Excluding IAMP and SSGA costs)                                |
| Figure 7.2: Summary of infrastructure needs for SSGA   |

# **1** Introduction

#### What is this document and why is it needed?

- 1.1 This document is the draft Infrastructure Delivery Plan (IDP –December 2020) and supports the delivery of infrastructure requirements for the Local Plan's adopted Core Strategy and Development Plan (CSDP) and emerging draft Allocations and Designations Plan (A&D Plan).
- 1.2 This update has been prepared in support of the Regulation 18<sup>1</sup> consultation for the draft A&D Plan and will be consulted upon alongside the draft A&D Plan during the period 18 December 2020 12 February 2021. All representations to the draft IDP will be reviewed and will inform a subsequent IDP update, which will be consulted upon alongside a Regulation 19 version of the A&D Plan.

## Why plan for infrastructure?

- 1.3 Providing housing and employment opportunities is not sufficient to create sustainable communities; there is a need to provide the necessary supporting "infrastructure". The CSDP provides policies which set the framework for the provision of infrastructure; the A&D Plan will allocate and designate land for the location of routes or sited infrastructure; and the IDP describes Sunderland's infrastructure requirements, setting down:
  - what is required,
  - when it is required,
  - the likely cost, and
  - how it will be funded.
- 1.4 This is a strategic document and does not detail every infrastructure project being planned in Sunderland; it does however set out the essential infrastructure projects needed to deliver the objectives of the CSDP and the draft A&D Plan. Any infrastructure requirements identified as a result of the content of the draft A&D Plan are included in the draft IDP schedule in Section 7 of this report.
- 1.5 The draft A&D Plan proposes to allocate two strategic development sites at Riverside, Sunderland and Washington Meadows. The infrastructure requirements for these two strategic sites are currently being assessed and will be identified in full, with estimated costings, responsible organisations and funding mechanisms, in the next update to the IDP, to support the Regulation 19 A&D Plan. The Council has published all known

<sup>&</sup>lt;sup>1</sup> The Town and Country Planning (Local Planning) (England) Regulations 2012

information in relation to strategic site infrastructures at this time and will provide full detail in the next IDP update.

### What is infrastructure?

1.6 Infrastructure is defined by the Cambridge dictionary<sup>2</sup> as:

*"the basic systems and services, such as transport and power supplies, that a country or organization uses in order to work effectively"* 

Infrastructure is therefore at the heart of town planning, and is usually categorised into physical, social and environmental infrastructure. It is commonly understood to include:

- Transport
- Water supply;
- Wastewater;
- Energy;
- Telecommunications;
- Waste;
- Health;
- Social care;
- Education;
- Flood risk; and
- Coastal change management.
- 1.7 The Planning Act 2008 (as amended by the Localism Act 2011) also defines infrastructure to include sporting and recreational facilities, and open spaces, which are included within this document.
- 1.8 Although affordable housing can be considered local infrastructure to support community needs, it is not included within the scope of this document, as the CSDP sets down that it will be provided by developers within new residential developments. Targets for provision have been developed through the Strategic Housing Market Assessment (SHMA) and appraised to ensure viability of the plan as a whole.
- 1.9 Infrastructure is not limited to the above categories, and other types have been discussed within this document. It should be noted that this document is not a comprehensive commentary of all types of potential infrastructure, and instead focuses on those types that are most closely linked to enabling housing and economic development.

<sup>&</sup>lt;sup>2</sup> http://dictionary.cambridge.org/dictionary/english/infrastructure

1.10 The infrastructure needs of a locality are influenced by a number of factors including: the growth/decrease in a population; the changing needs of a population such as ageing; and changes in travel-to-work patterns. Effective town planning responds to these changes through the strategy at the heart of the Local Plan; the Infrastructure Delivery Plan supports the policy approach by demonstrating deliverability of this strategy.

#### **Methodology and Governance**

- 1.11 Legislation, national planning policy and guidance describe how Local Authorities should plan for infrastructure provision in England. This IDP has been prepared in accordance with national policy and guidance; more details can be found below and within Section 2 of this document.
- 1.12 The IDP working group<sup>3</sup> has input into the preparation and update of this document. The following is a list of service areas that have representatives on this group.
  - Highways
  - Public rights of way and cycling
  - Drainage
  - Primary and Secondary Education
  - Public Health
  - Libraries
  - Museums & culture
  - Sports grounds
  - Parks, open spaces, leisure
  - Ecology and geodiversity
  - Waste

#### North East Combined Authority

- 1.13 Durham, Gateshead, Newcastle, North Tyneside, Northumberland, South Tyneside and Sunderland Councils came together to form a combined authority known as the North East Combined Authority (NECA).
- 1.14 The Combined Authority was responsible for the coordination of important strategic issues affecting the whole north east region, such as transport, skills and attracting investment. Its purpose was not to replace individual Councils but to continue to deliver the vast majority of services to local communities. The Combined Authority worked in partnership with north east local authorities to better share and prioritise resources,

<sup>&</sup>lt;sup>3</sup> See Appendix 2 for more details

assets and funding and to ensure that they were used to deliver sustainable economic growth. Investment decisions taken by the Combined Authority fully reflected business views ensuring that public investment was targeted to maximise business benefit, which is key to economic growth. The Combined Authority provided the formal accountability arrangements for the North East Local Enterprise Partnership.

- 1.15 However, on 1 November 2018 Parliament confirmed a £600 million devolution deal for the North of Tyne Authorities of Newcastle, North Tyneside and Northumberland, which resulted in the Mayoral North of Tyne Combined Authority (NTCA) assuming responsibility for the coordination of strategic issues, north of the Tyne. The NECA remains the coordinating authority for the South of Tyne Authorities of Gateshead, South Tyneside, Sunderland and Durham. The transport governance arrangements in the areas covered by County Durham, Northumberland, Gateshead, Newcastle, North Tyneside, South Tyneside and Sunderland Councils are distinct and are set out in the Newcastle Upon Tyne, North Tyneside and Northumberland Combined Authority (Establishment and Functions) Order 2018 (the Order). This Order provided for the arrangements for splitting the NECA into the NTCA and remainder of the NECA, for the south. Each of the two combined authorities are statutory Transport Authorities in their own right meaning that they have responsibility for strategic transport planning and the production of Transport Plans.
- 1.16 However, the former Tyne and Wear Authorities two in NTCA and three in NECA are also covered by a Passenger Transport Executive (Nexus) under the 1968 Transport Act. This arrangement can only be altered or dissolved through primary legislation. To overcome this, the two Combined Authorities administer transport through a North East Joint Transport Committee (NEJTC) comprising the Leaders of the seven local authorities. Responsibility for passenger transport in Tyne and Wear is delegated to the Tyne and Wear Sub-Committee whose responsibilities cover Nexus, Metro performance and the Tyne Tunnels. Responsibility for passenger transport in Durham and Northumberland is delegated back to those two individual authorities
- 1.17 For more information on NECA and their roles within the south of Tyne area, please visit their website: <u>http://www.northeastca.gov.uk</u>.

#### North East Local Enterprise Partnership

1.18 The North East Local Enterprise Partnership (NELEP) was established in 2011 between the seven local authority areas of Durham, Gateshead, Newcastle, North Tyneside, Northumberland, South Tyneside and Sunderland. It is a voluntary partnership between local authorities and businesses formed by the Department for Business, Innovation and Skills to help determine local economic priorities and strategically lead economic growth and job creation within that area.

- 1.19 The Local Enterprise Partnership is responsible for driving the delivery of the North East's Strategic Economic Plan (SEP) which provides the region's 'road map' to economic success, outlining how an extra 100,000 more and better jobs can be created by 2024. The SEP details how the NELEP will work together with partners, businesses and communities in an innovative, pro-active and cohesive way, to allow them to implement the Plan's ambitions.
- 1.20 For more information please visit their website: <u>http://www.nelep.co.uk/</u>

#### Duty to Co-operate

- 1.21 As part of the process of developing the CSDP, SCC engaged with neighbouring local authorities and other key partners to identify and broadly agree the approach to strategic planning matters.
- 1.22 A Memorandum of Understanding (MoU) was agreed in October 2012 by the Chief Executives of the seven Local Authorities of the North East Local Enterprise Partnership (plus the Northumberland National Park Authority); it has also been endorsed by the Leaders of each Council and Elected Mayor. The MoU was supported by an evolving joint Position Statement which was initially agreed in June 2013.
- 1.23 More detail on how the CSDP complied with the Duty to Cooperate was set out in the Duty-to-Cooperate Statement which was submitted alongside the CSDP. In addition, Sunderland City Council signed a number of Statements of Common Ground with neighbouring authorities which set out how strategic planning matters have been addressed.
- 1.24 During the preparation of the A&D Plan, the Council will continue to engage with neighbouring local authorities and key partners in regard to strategic planning matters, to comply with the Duty to Cooperate requirements. A detailed Duty to Cooperate Statement and Statements of Common Ground will be submitted along with the A&D Plan for examination to discharge the duty to cooperate. The statements will be reviewed by an independent Planning Inspector during the examination process. A Duty to Cooperate Statement has also been published alongside the draft A&D Plan setting out progress to-date.

#### Structure of this document

- 1.25 This IDP presents information in two sections for ease of use: a descriptive section and a detailed tabular schedule.
- 1.26 The descriptive section sets the context, how the IDP has been created and how it will be updated and describes the current situation and anticipated needs for infrastructure to support the growth of the City. In doing so, the IDP considers each type of infrastructure that plays a role in helping to support the growth of Sunderland and the

delivery of the CSDP and draft A&D Plan. For each type of infrastructure, an overview of the current level of provision is provided, together with likely capacity issues that may occur as a result of the delivery of the CSDP and draft A&D Plan, together with a brief analysis of how the planned provision can be delivered.

- 1.27 Information in the tabular schedule is either linked to projects to support the growth of the City as a whole or linked to specific sites to enable the delivery of those locations.
- 1.28 Information contained within this document detailing the costs of infrastructure projects and when they will be required is based on evidence gathered through discussions with stakeholders, partners' strategies, and technical studies from a range of Council services and external infrastructure providers. In some instances, due to the various stages of plan preparation, some information may not be available or will require further preparation by the Council and/or key partners. Where this is the case, this will be identified within the infrastructure schedule within Section 7 of this report.

#### Monitoring and review

- 1.29 The first draft IDP was prepared in April 2013 and noted that the IDP is a live document which seeks to reflect up to date information on infrastructure provision and requirements. It recognised that content would be updated in line with changes to plans and strategies from external partners and stakeholders.
- 1.30 Infrastructure requirements will change during the time taken to develop and adopt the emerging Plan, and over the Plan period, in line with changing local and national government priorities, and the impact of planned growth as it is delivered.
- 1.31 The delivery of infrastructure and the new infrastructure requirements will be monitored and updated on a regular basis, in line with the Council's usual reporting on plan monitoring in the Authority's Monitoring Report (AMR), enabling the IDP to be tied into the delivery of the CSDP and draft A&D Plan.
- 1.32 This document is the first update to the IDP since the CSDP was adopted in January 2020. Going forward, the IDP will be updated to reflect representations made during the Regulation 18 and 19 consultation stages of the A&D Plan's preparation.

#### **Contact details**

1.33 For further information about this document, please view the Council's website <u>http://www.sunderland.gov.uk/planningpolicy</u> or contact the Council's Strategic Plans team using the following details:

> Strategic Plans Civic Centre

Sunderland SR2 7DN 0191 561 1516 planningpolicy@sunderland.gov.uk

# 2 Context

### **National Planning Policy Framework**

2.1 The National Planning Policy Framework (NPPF) was published on 27 March 2012 and further updated in 2019. The Framework sets out the Government's planning policies for England and how these are expected to be applied. The NPPF must be taken into account in the preparation of local and neighbourhood plans, which in terms of infrastructure, requires that Local Plans should:

"[...] set out an overall strategy for the provision for the pattern, scale and quality of development, and make sufficient provision for [...] infrastructure for transport, telecommunications, security, waste management, water supply, wastewater, flood risk and coastal change management, and the provision of minerals, energy (including heat), [...] community facilities, cultural and green infrastructure." (para 20).

2.2 The NPPF goes on to state that:

"Strategic policy-making authorities should collaborate to identify the relevant strategic matters which they need to address in their plans. They should also engage with their local communities and relevant bodies including [...] local infrastructure providers (para 25).

[...] joint working should help to determine were additional infrastructure is necessary, and whether development needs that cannot be met wholly within a particular plan area could be met elsewhere (para 26).

### **Planning Practice Guidance**

2.3 This web-based resource is published by the Department for Communities and Local Government (DCLG) and provided more detail on the policies provided in the NPPF, giving an indication of the Secretary of State's views on how to implement those policies. Paragraph 18 of the now revoked PPG's Local Plans guidance usefully emphasised the role and importance of infrastructure planning, providing very detailed guidance on the matter:

"[...] The Local Plan should make clear, for at least the first five years, what infrastructure is required, who is going to fund and provide it, and how it relates to the anticipated rate and phasing of development. This may help in reviewing the plan and in development management decisions. For the later stages of the plan period less detail may be provided as the position regarding the provision of infrastructure is likely to be less certain. If it is known that a development is unlikely to come forward until after the plan period due, for example, to uncertainty over deliverability of key infrastructure, then this should be clearly stated in the draft plan.

Where the deliverability of critical infrastructure is uncertain then the plan should address the consequences of this, including possible contingency arrangements and alternative strategies. The detail concerning planned infrastructure provision can be set out in a supporting document such as an infrastructure delivery programme that can be updated regularly. However, the key infrastructure requirements on which delivery of the plan depends should be contained in the Local Plan itself [...]" (Ref ID: 12-018-20140306)

The requirements set out in the extract from the revoked PPG above have been incorporated into the methodology used through the preparation of this document. There has been no replacement PPG setting out infrastructure requirements, therefore the principles of the revoked PPG have been taken forward and applied in this update to the IDP.

### **Planning Obligations**

- 2.4 Planning Obligations (sometimes referred to as 'developer contributions') are tools available to Local Planning Authorities to utilise within the planning process. Specifically, their use should be considered when an otherwise unacceptable development could be made acceptable in planning terms through an obligation being provided by the developer. In terms of infrastructure, this can either be "in kind" where infrastructure is directly supplied by the developer, or it can be a financial contribution paid to the Council or passed to a third party to fund the provision of the infrastructure. Planning Obligations are used to secure measures that cannot generally be secured by imposing a planning condition or by other statutory means.
- 2.5 The Council adopted a Planning Obligations Supplementary Planning Document in June 2020<sup>4</sup>. This document supports CSDP Policy ID2 which seeks developer contributions for infrastructures. It sets out the methods of calculation for contributions and provides transparency for the user.

<sup>&</sup>lt;sup>4</sup> Sunderland City Council: Planning Obligations Supplementary Planning Document (June 2020) (Website) <u>https://www.sunderland.gov.uk/media/22407/Planning-Obligations-</u> <u>SPD/pdf/Planning\_Obligations\_SPD.pdf?m=637279190977630000</u>

### **Community Infrastructure Levy**

- 2.6 The Community Infrastructure Levy (CIL) was introduced through the Planning Act 2008, followed by secondary legislation in 2010 onwards. The levy allows local authorities to raise funds from owners or developers of land undertaking new developments. The CIL is collected through the preparation of a Charging Schedule, supported by a range of infrastructure planning and economic viability evidence.
- 2.7 The Council has not undertaken work to implement a Community Infrastructure Levy Charging Schedule (CIL) in the short term but may review and potentially revise this approach having regard to relevant evidence.
- 2.8 If a CIL was to be adopted in Sunderland, it would be a non-negotiable schedule of tariffs set down in a document referred to as the CIL Charging Schedule, which would be reviewed on a regular basis. The money raised through the levy would help to top-up fund the infrastructure needed to deliver the objectives of the Local Plan.
- 2.9 The Government commissioned an independent review of CIL in November 2015 to assess the extent to which CIL does or can provide an effective mechanism for funding infrastructure, and to recommend changes that would improve its operation in support of the government's wider housing and growth objectives. The CIL Review Team paper<sup>5</sup> was published alongside the Housing White Paper in February 2017. Proposals were published for consultation in March 2018 that reflected the CIL Review Team paper<sup>6</sup>. The proposed reforms set out in the consultation sought to deliver the following objectives:
  - Reduce complexity and increase certainty for local authorities and developers; which will give confidence to communities that infrastructure can be funded.
  - Support swifter development by focusing viability assessment on plan making, rather than decision making (when planning applications are submitted). This speed up the planning process by reducing scope for delays caused by renegotiation of developer contributions.
  - Increase market responsiveness so that local authorities can better target increases in value; while reducing the risks for developers in an economic downturn.
  - Improve transparency for communities and developers as to where contributions are spent with an expectation that all viability assessments will be made publicly available, subject to some very limited circumstances. This will

<sup>&</sup>lt;sup>5</sup> The CIL Review report is available at the following website:

https://www.gov.uk/government/publications/community-infrastructure-levy-review-report-to-government <sup>6</sup> The consultation document is available at : <u>https://www.gov.uk/government/consultations/supporting-housing-delivery-through-developer-contributions</u>

increase accountability and confidence that sufficient infrastructure will be provided.

- Allow local authorities to introduce a Strategic Infrastructure Tariff to help fund or mitigate strategic infrastructure, ensuring existing communities can benefit.
- 2.10 The Government published its response to the consultation setting out how reforms would be taken forward in Autumn 2018<sup>7</sup>. A technical consultation was further published in December 2018, seeking views on whether draft regulations would deliver the Government's intended policy outcomes without giving rise to unintended consequences. The summary of responses to the technical consultation and the Government's proposed way forward, was published in June 2019<sup>8</sup>.
- 2.11 In summary, the Government proposes the following modifications to regulations to secure CIL and developer contributions:
  - To speed up and streamline the introduction of the levy, the Government will prepare planning guidance on consultation requirements and taking consultation responses into account. The guidance will make clear that a minimum four-week consultation period will be required when consulting on a CIL charging schedule;
  - Lift the pooling restriction of a maximum of five section 106 obligations to fund a single infrastructure project;
  - Introduce a more proportionate penalty for the failure to submit a commencement notice to the charging authority. This penalty is proposed to be charged at whichever is lower, a surcharge of 20% of the chargeable amount, or £2,500;
  - Implement a mechanism to enable reductions in the Levy liability to be calculated at the rate that applied when the original permission was granted;
  - Consolidate all regulations relating to the calculation of Levy liabilities into a single schedule for ease of use;
  - Amend the regulations to improve transparency around indexation, indexing the Levy to publicly accessible data (Building Cost Information Services (BCIS) All-in Tender Prices Index). The Royal Institution of Chartered Surveyors will produce a bespoke index for the Levy;
  - Amend the regulations to request that Local Authorities replace Regulation 123 lists with annual infrastructure statements and identify what authorities will be required to report in their infrastructure funding statements. This includes removing the

<sup>&</sup>lt;sup>7</sup> The Government's response is available at: <u>https://www.gov.uk/government/consultations/supporting-housing-delivery-through-developer-contributions</u>

<sup>&</sup>lt;sup>8</sup> The Government's response to the technical consultation to reform developer contributions is available at: <u>https://assets.publishing.service.gov.uk/government/uploads/system/uploads/attachment\_data/file/806284/Develop</u> <u>er\_contributions\_government\_response.pdf</u>

requirement to provide a forecast of anticipated future income from the Levy and planning obligations;

- •Allow Local Planning Authorities to seek proportional and reasonable contributions towards the monitoring and reporting of planning obligations through S106 agreements; and
- Introduce regulations for the exemption of starter homes from the Levy.

#### Local Context and Planning Policy

- 2.12 Sunderland is a large city on the North East coast of England, bounded by County Durham to the South and West, Gateshead to the North West, South Tyneside to the North, and the North Sea to the East. The River Wear bisects the city and flows to the busy Port of Sunderland. Sunderland is not focussed on just a single city centre, but also on several surrounding town and district centres, and benefits from the main arterial connections of the A19 and A1. More recently, developments have taken place away from the urban centres, towards out-of-town industrial locations and business parks at Doxford International, Nissan, Washington, Rainton, and the north bank of the Wear.
- 2.13 Outside the city centre lie a number of distinct communities. The south and west of the city, including Houghton-le-Spring, Hetton-le-Hole, Copt Hill and Shiney Row, is known as the Coalfield area, as coal has been mined there since Roman times. The Washington area developed around coalmining and it expanded rapidly following its designation as a New Town in 1965 and has been part of Sunderland district since 1974.
- 2.14 Sunderland currently has approximately 126,000 dwellings, with the vast majority of these being houses, and a population of 277,417 in 2018<sup>9</sup>. Despite a number of years of population decline, the population of the city has started to grow again and is expected to reach circa 290,000<sup>10</sup> by the end of the plan period in 2033. To support growth, the CSDP plans for 13,410 net additional dwellings; and at least 7,200 new jobs over the plan period between 2015 and 2033. The overall spatial strategy for the city is set out in Policy SP1 of the CSDP, and this provides direction for where new development should be located; Policy SP1 is shown in Figure 2.1 below. The CSDP identifies three strategic locations which are considered to be critical to the economic regeneration and housing growth of the city, the International Advanced Manufacturing Park (IAMP) located north of the Nissan plant, the South Sunderland Growth Area (SSGA), and the former Vaux Brewery site (known as "Vaux"). However, the Vaux strategic site is proposed to be superseded by policy SS8 of the draft A&D Plan, which

<sup>&</sup>lt;sup>9</sup> ONS 2018 Mid-Year Population Estimate

<sup>&</sup>lt;sup>10</sup> Sunderland Updating the Demographic Evidence, Edge Analytics, October 2016

seeks to develop the Vaux site as part of a wider masterplan for the Sunderland Riverside area.

| 5P1 C                    | Policy<br>Development Strategy   |
|--------------------------|--|
|                          | oport sustainable economic growth and meet people's needs, the council, working with local ities, its partners and key stakeholders will:  |
| i.<br>ii.                | deliver at least 13,410 net new homes and create sustainable mixed communities which are supported by adequate infrastructure; create at least 7,200 new jobs, particularly in key growth sectors;   |
| iii.<br>iv.              | develop at least 95ha of employment land;<br>deliver at least 45,400m <sup>2</sup> new comparison retail development; and  |
| V.                       | ensure that sufficient physical, social and environment infrastructure is delivered to meet identified needs.  |
|                          | identified fields.   |
| . The s                  | patial strategy seeks to deliver this growth and sustainable patterns of development by:   |
| . The sı<br>i.           | batial strategy seeks to deliver this growth and sustainable patterns of development by:<br>supporting the sustainability of existing communities through the growth and regeneration of<br>Sunderland's sub-areas including the Urban Core (Policy SP2), Washington (Policy SP3),<br>North Sunderland (Policy SP4), South Sunderland (Policy SP5) and the Coalfield (Policy   |
|                          | batial strategy seeks to deliver this growth and sustainable patterns of development by:<br>supporting the sustainability of existing communities through the growth and regeneration of<br>Sunderland's sub-areas including the Urban Core (Policy SP2), Washington (Policy SP3),   |
| i.                       | batial strategy seeks to deliver this growth and sustainable patterns of development by:<br>supporting the sustainability of existing communities through the growth and regeneration of<br>Sunderland's sub-areas including the Urban Core (Policy SP2), Washington (Policy SP3),<br>North Sunderland (Policy SP4), South Sunderland (Policy SP5) and the Coalfield (Policy<br>SP6);<br>delivering the majority of development in the Existing Urban Area;<br>emphasising the need to develop in sustainable locations in close proximity to transport hubs   |
| i.<br>ii.<br>iii.<br>iv. | batial strategy seeks to deliver this growth and sustainable patterns of development by:<br>supporting the sustainability of existing communities through the growth and regeneration of<br>Sunderland's sub-areas including the Urban Core (Policy SP2), Washington (Policy SP3),<br>North Sunderland (Policy SP4), South Sunderland (Policy SP5) and the Coalfield (Policy<br>SP6);<br>delivering the majority of development in the Existing Urban Area;<br>emphasising the need to develop in sustainable locations in close proximity to transport hubs;  |
| i.<br>ii.<br>iii.        | batial strategy seeks to deliver this growth and sustainable patterns of development by:<br>supporting the sustainability of existing communities through the growth and regeneration of<br>Sunderland's sub-areas including the Urban Core (Policy SP2), Washington (Policy SP3),<br>North Sunderland (Policy SP4), South Sunderland (Policy SP5) and the Coalfield (Policy<br>SP6);<br>delivering the majority of development in the Existing Urban Area;<br>emphasising the need to develop in sustainable locations in close proximity to transport hubs   |
| i.<br>ii.<br>iii.<br>iv. | batial strategy seeks to deliver this growth and sustainable patterns of development by:<br>supporting the sustainability of existing communities through the growth and regeneration of<br>Sunderland's sub-areas including the Urban Core (Policy SP2), Washington (Policy SP3),<br>North Sunderland (Policy SP4), South Sunderland (Policy SP5) and the Coalfield (Policy<br>SP6);<br>delivering the majority of development in the Existing Urban Area;<br>emphasising the need to develop in sustainable locations in close proximity to transport hubs;<br>delivering the right homes in the right locations through the allocation of homes in the A&D<br>Plan, the allocation of South Sunderland Growth Area and The Vaux and amending the Gree |

Figure 2.1 Policy SP1 Sustainable Development Strategy to deliver economic growth and sustainable patterns of development (Source: Sunderland City Council CSDP January 2020)

- 2.15 The draft A&D Plan identifies a further two strategic sites as focuses for residential growth and mixed uses, Sunderland Riverside and Washington Meadows. Both sites are supported through policies within the draft A&D Plan. Policy SS8 seeks to bring forward development at Sunderland Riverside and Policy SS9 at Washington Meadows. Both of these sites will be supported by their own Supplementary Planning Documents, which will ensure a good quality scheme.
- 2.16 A suite of policies throughout the CSDP ensures that sufficient infrastructure is provided to support new development and ensure sustainable growth for the City, with a dedicated policy identifying delivery mechanisms (Policy ID1) to ensure proposed development is acceptable in planning terms. Policy ID2 of the CSDP sets out the planning obligations that may be required to make development acceptable and is

supported by an adopted <u>Planning Obligations Supplementary Planning Document</u> (June 2020)<sup>11</sup> setting out contributions expected towards infrastructure provision.

## Funding mechanisms

- 2.17 Funding for infrastructure comes from a variety of sources, including the Council's own capital budget, S106 developer contributions, the New Homes Bonus, Government grants and grants from other public bodies. Bids are usually prepared using evidence to demonstrate why the funds are needed, prior to receiving the grants. Sources of funding change over time, however recent sources of funding are listed below:
  - Department of Health
  - Department for Education
  - Department for Transport
  - Growing Places Fund Grant
  - Regional Growth Fund
  - Coast Protection
  - Coastal Communities Fund
  - Local Growth Fund
  - Local Authority Accelerated Construction Fund (LAAC)
  - Housing Infrastructure Fund (HIF)
  - Better Care Fund Grant.
  - Heritage Lottery Fund (HLF)
  - European Regional Development Fund (ERDF)
  - Homes England
  - Arts Council
- 2.18 Where sources of funding are anticipated to be used to deliver infrastructure projects, they will be detailed in the schedule towards the end of this document.

<sup>&</sup>lt;sup>11</sup> Sunderland Planning Obligations Supplementary Planning Document (June 2020) at <u>https://www.sunderland.gov.uk/media/22407/Planning-Obligations-SPD/pdf/Planning\_Obligations\_SPD.pdf?m=637279190977630000</u>

# **3 Strategic Developments**

## **International Advanced Manufacturing Park**

- 3.1 An Area Action Plan (AAP) was prepared jointly by Sunderland City Council and South Tyneside Council to guide the comprehensive delivery of the International Advanced Manufacturing Park (IAMP) over the next 15 years. The IAMP AAP was adopted in November 2017 and forms a statutory part of the Local Plan for each authority.
- 3.2 Located next to the Nissan car manufacturing plant, straddling Sunderland and South Tyneside, the IAMP will provide approximately 392,000 sqm of new floorspace for automotive and other advanced manufacturing, engineering and related distribution businesses, delivered on a site of 150 hectares, creating 7,000 jobs directly on the site with many more in the wider area. A further 135 hectares of land within the AAP area will be retained for ecological and landscape mitigation within the Green Belt.
- 3.3 The IAMP was designated by the Secretary of State as a Nationally Significant Infrastructure Project (NSIP) in September 2015. This means that the IAMP proposal itself must be authorised by a Development Consent Order (DCO) under the Planning Act 2008. In the autumn of 2017, the first phase of IAMP (IAMP One) was extracted from the NSIP boundary in order to allow planning permission to be determined locally. This has since received planning permission with building work commencing on site and the first buildings now completed and occupied. The remainder of IAMP will progress via the DCO route. The Government has also announced that 25 hectares within the early phases of the IAMP has the benefit of Enterprise Zone status.

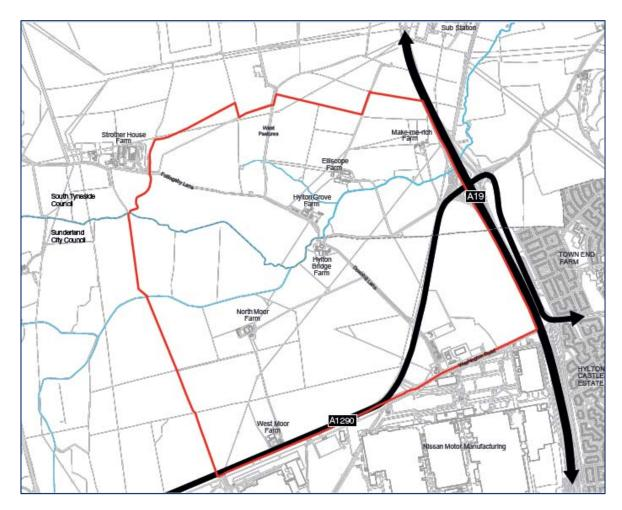


Figure 3.1: IAMP Boundary (Source: AAP Document, 2017)

- 3.5 The AAP provides a policy context against which to consider future applications for DCOs and planning permission. It should be read as a whole alongside policies within the emerging and adopted Sunderland and South Tyneside Local Plans as these will continue to apply within the IAMP area, except where there is a site specific policy set out in the IAMP AAP.
- 3.6 An Infrastructure Delivery Plan (IDP) was prepared to support the preparation of the IAMP AAP, this identifies the types of infrastructure needed to bring forward the development, and summarises these needs, together with the lead delivery agencies and mechanisms. The IDP for the IAMP has been prepared as an independent and freestanding document. The infrastructure detailed in the IDP for the IAMP is set out in Appendix 1 of this document.
- 3.7 For more information on IAMP, please visit the dedicated webpage:

https://www.sunderland.gov.uk/article/12757/International-Advanced-Manufacturing-Park

#### Riverside

- 3.8 Riverside Sunderland is located in the heart of the Urban Core (see Figure 3.2). The site, which straddles the River Wear, extends from High Street West in the south, across St Mary's Boulevard to the former Vaux Brewery site which overlooks the Wear. On the south bank of the river, the site also includes the riverside, Galley's Gill, Farringdon Row and Ayre's Quay. On the north bank it includes the riverside, Sheepfolds and Bonnersfield.
- 3.9 It is the Council's vision that Riverside Sunderland will become a new business district which will rebalance the city economy by providing modern offices, workspace and studios for a range of businesses, encouraging start-up businesses and attracting inward investment to the City Centre. The creation of a new central business district spanning the Vaux and the Heart of the City<sup>12</sup> will deliver a new focus of employment and economic activity, with high quality offices and commercial facilities. This vision is outlined in the Riverside Sunderland Masterplan<sup>13</sup>.
- 3.10 In addition, four new neighbourhoods at Vaux, Farringdon Row/Ayre's Quay, Sheepfolds and Bonnersfield which connect with each other across the Wear Basin will form a new community on the river. These neighbourhoods will be highly liveable and sustainably connected communities, linked with a revitalised Riverside Park.

<sup>&</sup>lt;sup>12</sup> The Heart of the City refers to one of the neighbourhoods identified through the Riverside Sunderland SPD, which is includes Keel Square and the eastern section of High Street West. For further information see the Riverside Sunderland SPD.

<sup>&</sup>lt;sup>13</sup> www.riversidesunderland.com



Figure 3.2.2: Riverside Boundary (Source: Riverside Sunderland Supplementary Planning Document)

- 3.11 During recent years Riverside Sunderland has seen new investment and development, with The Beam, a modern office building, opening on the Vaux site in 2019. Sunderland's new City Hall is under construction and is due for completion in 2021. Legal & General has announced a £100m investment in new office space on development sites close to The Beam, and planning permission has been granted for an 80-bed 4-star hotel adjacent to Keel Square. Complementary heritage-led regeneration activity, revitalising and re-using key listed buildings along the High Street, is also currently being delivered within the Riverside Sunderland area.
- 3.12 The draft A&D Plan identifies Riverside as a strategic site and identifies draft policy SS8, to facilitate its delivery. The Council has also prepared a Riverside Sunderland

SPD to facilitate the implementation of the Riverside Sunderland Masterplan in a comprehensive and coordinated way, to provide a basis for informed and transparent planning decisions and to establish development principles and design guidelines.

#### **South Sunderland Growth Area**

- 3.13 The South Sunderland Growth Area (SSGA) comprises 277 hectares of land and has the potential to accommodate around 3,000 new dwellings over the next 15-20 years and meet 20% of the city's future housing, providing much needed larger detached dwellings within a high quality environment and setting. SSGA comprises of four development sites:
  - Chapelgarth
  - Land North of Burdon Lane
  - Cherry Knowle
  - South Ryhope.

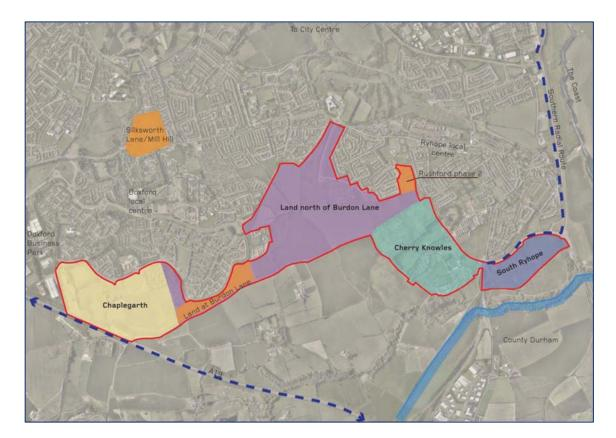


Figure 3.3.3: South Sunderland Growth Area (Source: SSGA Supplementary Planning Document, June 2020)

3.14 Due to the scale of development, there is a need to ensure provision of the supporting infrastructure which is essential to the creation of sustainable communities. This is likely to comprise a new primary school, a neighbourhood centre, community/cultural

facilities, open space, woodlands, cycleways and footpaths and the completion of the Ryhope-Doxford Link Road.

- 3.15 The HRA Screening Report for the SSGA identified that the development of the area would undoubtedly result in Likely Significant Effects (LSEs) on the European designations on the coast the SPA/Ramsar & SAC, particularly as a consequence of human recreational disturbance. As such it is necessary to provide appropriate mitigation measures to counter any LSEs that might result as a consequence of development at the SSGA. The creation of South Sunderland Areas of Additional Natural Greenspaces (SSAANGs) will be required to provide areas of alternative natural greenspace to divert people from the coast. Green links should be created to ensure all SSAANGS are well-connected to one another, producing a network of accessible SSAANGs, while designated sites should not be used as SSAANGS.
- 3.16 The SPD for the SSGA provides further detail on what type and quantum of development would be suitable for each of the sites. It is envisaged that the sites will be able to accommodate approximately the following numbers of dwellings:
  - Chapelgarth 750 dwellings,
  - Land North of Burdon Lane 1000 dwellings,
  - Cherry Knowle 800 dwellings,
  - South Ryhope 450 dwellings.
- 3.17 Key infrastructure to be provided includes:
  - Over 50ha of greenspace
  - A new 1.5 form entry primary school which will also serve as a community hub
  - Extension of two existing primary schools in close proximity to SSGA
  - Wheeled sports area
  - Formal play space
  - 3G sports pitch
  - Multi-use games area
  - Allotments
  - Small retail hub
  - Extra care facility
  - Extensive footpaths, cycleways and bridleways
  - Sections of Burdon Lane to become a multi-user route
  - Completion of the Ryhope-Doxford Link Road
  - 10% Affordable Housing
  - Family & Executive Housing
- 3.18 An Infrastructure Delivery Study (IDS) has been prepared to support the adopted SSGA Supplementary Planning Document (SPD). This IDS details the requirements,

quantum and phasing of social and physical infrastructure associated with the sites in the SSGA and provides costs for the Ryhope Doxford Link Road.

3.19 The IDS for the SSGA has been prepared as a standalone document. Due to the reliance on the SSGA for the delivery of the CSDP, projects that have been identified within the IDS have been replicated within this document, and clearly identified in the infrastructure schedule as such.

#### **Washington Meadows**

- 3.20 The CSDP submission document proposed to release eight Green Belt sites in Washington for residential development, totalling approximately 670 dwellings. However, during the examination of the CSDP the inspector recommended several of the sites should be retained as Green Belt and not brought forward for residential development, thus resulting in a deficit of approximately 340 dwellings in Washington and resulting in only 7% of future housing being located within the town
- 3.21 Policy SS3 of the adopted CSDP safeguards Land to the East of Washington for future development beyond the plan period. The CSDP makes it clear that consideration will be given to an early release of the safeguarded land through the A&D Plan, if required.
- 3.22 In preparation of the draft A&D Plan and its supporting evidence base, it became clear that in order to ensure a sufficient supply of deliverable and developable housing sites within the city throughout the plan period and beyond (including a buffer of approximately 10% to ensure deliverability), it would be necessary to release the Safeguarded Land early. Through its early release, it would also help to ensure an appropriate supply of housing land within the Washington sub-area and the City. Further justification for the early release of the safeguarded land can be found in the Safeguarded Land Report which forms part of the draft A&D Plan's evidence base.
- 3.23 To ensure that the land east of Washington, meets its potential and realises the Council and community's aspirations, a comprehensive approach to its development is necessary to ensure that the infrastructure required to make the site sustainable is delivered in a timely manner. Therefore, a Supplementary Planning Document Scoping Report<sup>14</sup> has been undertaken and also forms part of the A&D Plan's evidence base.
- 3.24 It is proposed that the Land east of Washington will deliver a sustainable new community in a high quality, distinct, well designed, landscape setting providing an attractive and desirable place to live (Figure 3.4). The strategic site will be known as Washington Meadows and will seek to deliver a healthy, liveable and vibrant new community. The new sustainable neighbourhood will provide for a mix of housing sizes, types and tenures, including affordable housing and provide homes which are

<sup>&</sup>lt;sup>14</sup> North East Washington Supplementary Planning Document Scoping Report (December 2020)

energy efficient and embed low carbon. Washington Meadows is supported in the draft A&D Plan through Policy SS9.

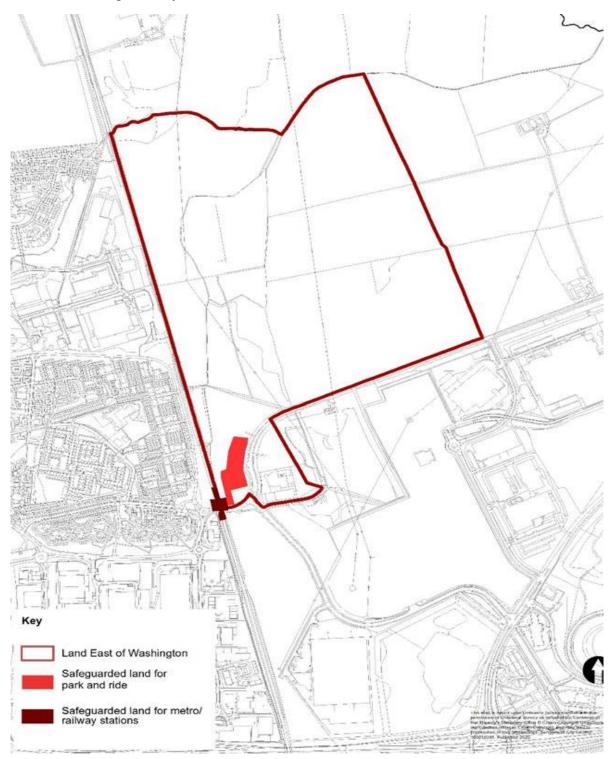


Figure 3.4.4: Land East of Washington (Source: Land East of Washington SPD Scoping Report (December 2020)

| Sources of information   |  |  |  |
|--|--|--|--|
| Sunderland City Council and South Tyneside Council, 2017, International              |  |  |  |
| Advanced Manufacturing Park Area Action Plan [ONLINE]                                |  |  |  |
| https://www.sunderland.gov.uk/media/19834/International-Advanced-Manufacturing-Park- |  |  |  |
| Area-Action-Plan-2017-2032-Adopted-Nov-  |  |  |  |
| 2017/pdf/International Advanced Manufacturing Park IAMP Area Action Plan 2017-       |  |  |  |
| 2032Nov_2017.pdf?m=636477263205830000  |  |  |  |
| Sunderland Council, 2020, Core Strategy and Development Plan [ONLINE]                |  |  |  |
| https://www.sunderland.gov.uk/CSDP   |  |  |  |
| Sunderland Council, 2020, Riverside Sunderland Draft Supplementary Planning          |  |  |  |
| Document [ONLINE] https://www.sunderland.gov.uk/article/12801/Allocations-           |  |  |  |
| and-Designations-Plan  |  |  |  |
| Sunderland Council, Riverside Masterplan [ONLINE]                                    |  |  |  |
| https://www.riversidesunderland.com/   |  |  |  |
| Sunderland Council, 2020, South Sunderland Growth Area Supplementary                 |  |  |  |
| Planning Document [ONLINE] https://www.sunderland.gov.uk/media/22413/SSGA-           |  |  |  |
| SPD-June-2020/pdf/SSGA SPD - June 2020.pdf?m=637279202064570000                      |  |  |  |
| Sunderland Council, 2020, North East Washington Supplementary Planning               |  |  |  |
| Document Scoping Report [ONLINE]   |  |  |  |
| https://www.sunderland.gov.uk/article/12801/Allocations-and-Designations-Plan        |  |  |  |
| Sunderland Council, 2020, Safeguarding Land Report [ONLINE]                          |  |  |  |
| https://www.sunderland.gov.uk/article/12801/Allocations-and-Designations-Plan        |  |  |  |
|  |  |  |  |

# **4** Physical Infrastructure

#### **Transport Overview**

- 4.1 Sunderland has adequate road and rail transport links to the rest of the North East and further afield, with the A19 trunk road passing through the City, rail links to the rest of the UK, the Metro, and buses servicing most of Sunderland. Figure 4.1 provides an overview of the transport network across the City.
- 4.2 The road network within Sunderland is made up of a hierarchy of routes, with the strategic highway network being maintained by Highways England, and the local highway network being maintained by the City Council.
- 4.3 In Sunderland, Highways England is responsible for the A19 and A194(M).
- 4.4 Nexus is the Passenger Transport Executive, which is responsible for coordinating public transport in Sunderland and the rest of Tyne and Wear including:
  - Operating the Tyne and Wear Metro;
  - Coordinating local bus services;
  - Maintaining bus stops and most bus stations;
  - Providing public transport information; and
  - Administrating the English National Concessionary Travel Scheme (ECNTS).
- 4.5 More detail on the road network, public transport, walking and cycling is provided in the sections below.

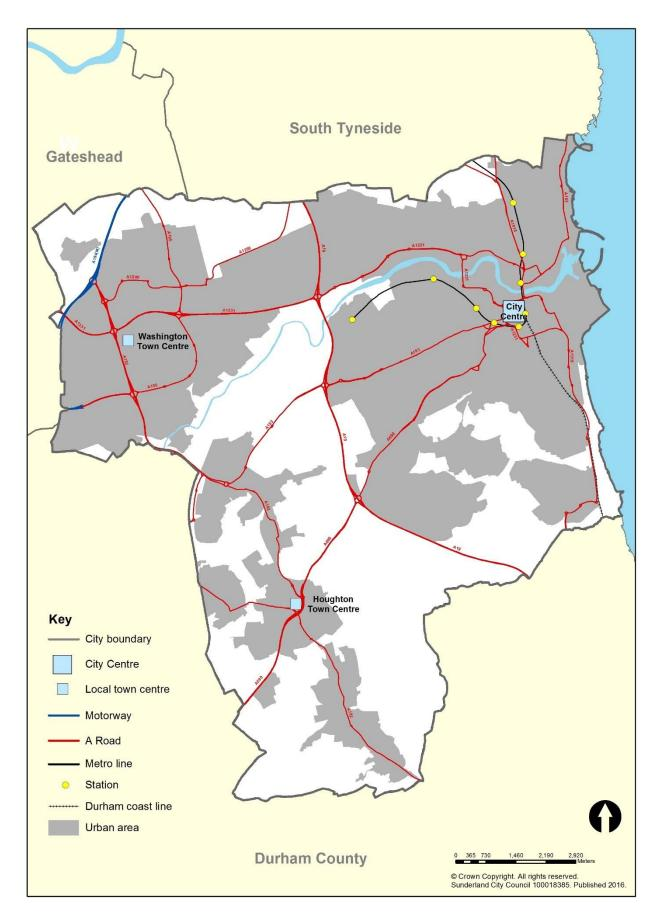


Figure 4.1: Map Showing the Highway, Metro and Rail Network Across Sunderland (Source: SCC)

#### The Road Network

#### **Current Provision**

- 4.6 The Local Transport Plan is a statutory document which sets out priorities and objectives for the development of transport. The plan is then used to bid for funds from the Government and as the policy basis for transport measures. Sunderland City Council worked with the other authorities in Tyne and Wear, and Nexus, to produce the third Local Transport Plan (LTP3) which was completed in March 2011 and covers the period between 2011 and 2021.
- 4.7 Since the publication of the LTP, strategic transport policy is now overseen by the North East Joint Transport Committee (JTC), which is currently developing a further iteration of a Local Transport Plan to cover the whole area of the combined authority. The then North East Combined Authority published an initial document in December 2016 which set out a manifesto for how the Combined Authority will deliver sustainable transport solutions across the North East over the next 20 years. The intentions set out in the manifesto have fed into a consultation draft of the North East Transport Plan 2021 2035 produced by the JTC.
- 4.8 The Transport Manifesto set out a vision that states:

"The North East needs good transport that enables economic growth and sustains jobs and communities.

We want to make sense of transport so that for people who live, work and visit here it is easy to use, reliable, affordable and accessible. Transport must also work for businesses that are located here or are looking at moving to the North East. We want a transport system that reflects the character of our area: hard-working, efficient, accessible, and friendly."

- 4.9 The vision has been translated into seven themes:
  - 1. Accessible: it should run as near as possible to where people live and want to travel to, and where businesses are (or want to be) located. It should be usable by everyone.
  - 2. Affordable: as far as possible, transport should be provided at a reasonable cost relative to the journey being undertaken.
  - 3. Reliable: the transport network should be one that we can rely on to work, with buses and trains running on time and congestion at a minimum.
  - 4. Easy to use: it should be easy to plan safe journeys, find out the best way to travel, pay for tickets and get all the essential information for your journey.
  - 5. Safe: the transport network should be, and be seen to be, safe regarding both road safety and also crime and fear of crime on public transport. Vulnerable users should be given greater protection than they currently are.

- 6. Sustainable: the attractiveness of sustainable modes of transport should be improved. Transport should not have an adverse impact on the environment.
- 7. Integrated: the transport network should be connected so that people can switch easily between modes, and timings and methods of payment complement each other.
- 4.10 These seven themes have then been expanded into a set of guiding principles, which will govern what the North East Joint Transport Committee is trying to achieve:
  - 1. Good access to workplaces, services, shops and leisure
  - 2. Well-maintained, climate-resilient and safe transport networks
  - 3. Less road congestion
  - 4. More sustainable travel
  - 5. Growth in economic activity
  - 6. Better air quality and lower carbon emissions
  - 7. Healthy, active lifestyles
  - 8. Efficient use of transport assets
  - 9. Land use planning that favours sustainable travel
  - 10. Equality of opportunity
  - 11. Better cycling network
  - 12. Better connectivity across the UK
  - 13. Expand the public transport network
- 4.11 The previous third Local Transport Plan aimed to show how transport could address some of the key challenges of the area, including economic regeneration; climate change; equality of opportunity; and safety, security, health and quality of life. Walking, cycling, public transport, freight, and car travel were all considered.
- 4.12 The Transport Plan for the North East<sup>15</sup> was published in November 2020 for consultation. This document sets out the strategic transport vision and objectives for the North East region to 2035. The overall vision for the North East is to "Move to a green, healthy, dynamic and thriving North East" The draft plan seeks to deliver this vision by;
  - Becoming a carbon neutral North East through initiation of actions to make travel in the North East net carbon zero;

<sup>&</sup>lt;sup>15</sup> Transport Plan for the North East <u>https://www.transportnortheast.gov.uk/wp-content/uploads/2020/11/Full-</u> <u>Transport-Plan.pdf</u>

- Overcome inequality and grow the economy to first return the region to pre-Covid-19 GDP and employment levels and then to move forward in pursuit of economic ambitions set in the Local Enterprise Partnerships Strategic Economic Plan;
- Become a healthier North East to better health outcomes for people in the region by encouraging active travel and getting people to travel by more sustainable means, improving air quality, helping the region to attain health levels at least equal to other regions in the UK;
- Provide appealing sustainable transport choices to make sustainable travel, including cycling and walking, a more attractive, greener, and easy alternative to getting around; and
- Provide a safe and secure transport network.

#### **Planned Provision and Funding**

4.13 The Sunderland Strategic Transport Corridor is an on-going project, split into phases, to link brownfield sites along the river, the Port of Sunderland, and the industrial area of Hendon, to the strategic road network at the A19. The project includes a new bridge (the Northern Spire) over the River Wear which has a key role in regenerating Sunderland by relieving congestion, improving access and encouraging inward investment; the Northern Spire opened in Summer 2018. Work has commenced on Phase 3 of the SSTC, which will link the southern bridgehead to the city centre.

4.14 A Transport Assessment of the CSDP was undertaken in 2017 which considered the likely impacts on the road network across Sunderland, and any mitigation required ensuring the CSDP was deliverable. The emerging transport assessment stated:

"The purpose of the transportation assessment is to guide the emerging Local Plan and the supporting Infrastructure Delivery Plan (IDP). The main requirements of the transportation assessment are to assess the suitability of the local highway network impacted by the Local Plan strategic sites and identify potential network improvements to enable the delivery of Sunderland's Local Plan."

4.15 The Transport Assessment provided a summary of potential mitigation measures for those junctions which were forecasted to become over-saturated during the Local Plan period. In Chapter 7 of the assessment it is stated:

"The areas of the highway network that will be impacted by traffic generated by the Local Plan development sites are generally centred around the IAMP site (Washington) and the residential sites surrounding Burdon Lane (Sunderland south sub-area). The highway network adjacent to Burdon Lane, for example, mainly consists of one-lane carriageways which do not provide sufficient capacity for the traffic demand generated by the proposed residential sites, which subsequently causes delay and queuing at the key junctions, such as those providing access to the A19.

...mitigation should not be explored in isolation for one specific location on the highway network but should rather consider the links/approaches to junctions, as well as the operation of the junctions themselves. New bus and cycle connections should also be considered to reduce the need to travel by vehicles."

- 4.16 A number of minor and major mitigation measures were suggested in the assessment (see Tables 21 and 22 in the assessment). The assessment goes on to analyse the capital project schemes already within the NECA pipeline schemes noting where planned expenditure will assist in delivering the mitigation measures identified in Tables 21 and 22 of the assessment.
- 4.17 Additional modelling of the Local Plan was undertaken in 2018 with results published in the form of two addendum reports. The addendum reports present outputs from the further modelling required taking account of the proposed revisions to the Local Plan that emerged over the past twelve months and the updated SHLAA.
- 4.18 To support the preparation of the draft A&D Plan, a further update to the Transport Assessment (2020) has been undertaken. This modelled the allocations within the adopted CSDP and IAMP alongside those proposed within the draft A&D Plan. The results of the modelling exercise indicate that the implementation of the essential mitigation schemes modelled, would likely improve the overall network across Sunderland, with the addition of trips introduced from the retail, employment and housing developments as outlined within the Local Plan. However, in isolated

locations, the impact of traffic re-routing on the network, taking advantage of the improvements assessed, will worsen junction performance of a few limited locations towards the back end of the plan period. The locations of impact are the A19/Wessington Way/Sunderland Highway, A1290/Nissan Site and the A182/B1260.

- 4.19 The infrastructure schedule at the end of this document gives the latest information on highways schemes drawn from Sunderland City Council sources and the North East Combined Authority. The Council are continuing to hold regular meetings with Highways England in terms of managing and mitigating the potential impacts of proposed developments and allocations on the strategic road network and its key junctions.
- 4.20 The Strategic Road Network (SRN) in Sunderland consists of the A19 and A194(M). The SRN is fundamental to the sustainable growth of Sunderland and the wider north east area. In addition to the commuter routes referenced above, it is used by freight operators to carry products into and out of the region, particularly for Nissan and their 'just-in-time' supply chain. Given this mix, the route is put under strain at the peak times by commuter traffic.
- 4.21 A number of junction improvement schemes which will improve traffic flows on the A19 have already been identified and now have committed funding and are under construction including:
  - A19 Testo's junction in South Tyneside
  - A19 Downhill Lane junction near the boundary with Sunderland
  - A19 / A690 Doxford Park junction interim scheme
- 4.22 Highways England has modelled the impact of the Local Plan development to 2028 with these committed schemes in place and established that the highways infrastructure is insufficient to accommodate the anticipated increase in traffic on the SRN. Therefore, the following additional schemes will be required in order to adequately mitigate the impact of the plan to 2028:
  - Southbound widening of A19 between Downhill Lane and Wessington Way
  - Improvement to A19 Wessington Way junction, including upgrade to off slip roads, widening of A1231 to east of junction and upgrade to Ferryboat Lane junction
  - North and southbound widening of A19 between Chester Road and Doxford Park
  - Major scheme at Doxford Park junction to provide segregated left turn from A690 west to A19 north

- New road bridge over the A19 in North Sunderland to be delivered through the IAMP TWO Development Consent Order
- 4.23 Other schemes on the Local Road Network identified in the Schedule will assist in reducing the impact on the SRN and redistributing traffic on the Local Road Network (see Essential Schemes Table Section 7).
- 4.24 Substantially improved cycle connections will be an essential approach to mitigating the growth of demand for motorised travel capacity and impact on the SRN and LRN. Work is ongoing in regard to identifying priority schemes and their implementation, which will be identified in the emerging Local Cycling and Walking Infrastructure Plan (LCWIP), which is scheduled for adoption by Sunderland City Council in summer 2021.
- 4.25 The Council and Highways England are working together to further develop a delivery plan for the implementation of SRN measures and any further schemes which may be required to mitigate the plan to 2033, including identifying and bidding for any appropriate funding opportunities, and also, crucially, to assess the additional dwellings anticipated for delivery post 2032/33. As and when these proposals progress the Council will update the IDP accordingly.

#### Buses

#### **Current Provision**

- 4.26 Of all public transport modes, bus use is the most common in Sunderland. Despite encouraging the use of buses, car ownership is increasing, and bus patronage is falling. Measures such as the NECA Bus Strategy and bus corridor improvement schemes are seeking to increase patronage, by improving accessibility, frequency, speed and quality of services.
- 4.27 Although most parts of Sunderland are considered accessible by public transport, this conceals the overall lower level of provision in parts of the City, such as Washington and the coalfield area. Access to employment from these areas presents a challenge, in view of the degree of difficulty encountered in making some journeys by public transport.
- 4.28 There are three main bus operators in Sunderland: Stagecoach, Go North East and Arriva. These services are supplemented by smaller operators such as Compass Community Transport and Gateshead Central Taxis who operate secured services and secured works and scholars' services commissioned by Nexus. In the centre of Sunderland, Go North East operates Euro VI minibuses on the Connect 700/701/702 service, in partnership with Sunderland City Council, Sunderland University and

Nexus, providing a low emission bus service linking the university campuses, significant 'destinations' and the city centre.

#### **Planned Provision and Funding**

- 4.29 Private operators provide the majority of buses, the extent and frequency of services is at the commercial discretion of the operator concerned. Where routes are deregistered because they are not commercially viable, Nexus may examine the viability of providing the services on a subsidised basis subject to increasingly difficult budgetary constraints. If the decision is taken to provide a subsidy, the service is tendered and the most appropriate bidder in terms of cost and quality is awarded a contract to operate the service.
- 4.30 For the SSGA it is intended that public provision will be made from the start of development. Nexus has indicated that walking distances from the furthest extents of the key sites to existing bus routes are unacceptable. It will therefore be necessary to either divert existing bus services to serve the new developments, or to provide new routes. Developer contributions will be required to pump prime these additional and expanded services until there is sufficient patronage to provide a commercially viable service.
- 4.31 The Transport Assessment (2017) identified potential improvements to the public transport network which would improve connectivity between the largest Local Plan sites where movements between the sites are anticipated to be significant. Chapter 8 of the assessment concludes:

"Based upon this analysis, the following public transport accessibility enhancements would improve public transport connectivity between the largest residential and employment sites being delivered as part of the Local Plan (Appendix J):

• Connection 1: connecting Local Plan sites located in the northern part of Washington (sites 56, 538, 312, 258, 628, 632, 543, 252) with the cluster of employment sites (62, 64, 66 and 70) around the industrial parks along A1231, as well as Sunderland north sub-area and Sunderland city centre;

• Connection 2: connecting Sunderland city centre with the employment sites located on the Port and Hendon Industrial Estate, connecting to the large residential sites located on Burdon Lane in the Sunderland south sub-area, and connecting with Rainton Bridge North Industrial Estate;

• Connection 3: linking Sunderland city centre with the cluster of residential sites (sites 417, 115, 468 etc) located in the Coalfield sub-area which have the lowest level of public transport accessibility;

• Connection 4: connecting the residential sites situated south of IAMP in Washington to the IAMP employment site and the employment sites at the industrial parks around the A1231;

• Connection 5: linking Sunderland city centre and the Sunderland north sub-area with the residential sites in south-west Washington. This connection includes passing through Turbine Business Park;

• Connection 6: connecting Sunderland city centre with Sunderland south sub-area and with Rainton Bridge North Industrial Estate, via Burdon Lane, and the western sites in the Coalfield sub-area;

• Connection 7: connecting the major residential sites surrounding Burdon Lane in the Sunderland south sub-area with the major IAMP employment site in Washington, via the A19; and

• Connection 8: an alternative to connection 7 where the route takes an alternative path through the residential sites around Burdon Lane."

4.32 The improvements outlined within the Transport Assessment were identified as route connections and would be delivered by bus service providers, to provide greater connectivity across Sunderland. Therefore, there are no physical bus infrastructure schemes identified for inclusion in the infrastructure schedule in Section 7 of this report.

## The Metro and Rail Network

#### **Current Provision**

- 4.33 Network Rail is the owner and infrastructure manager of the National Rail Network in the UK. The local rail network in the NECA region is surprisingly sparse in relation to population. This is for two reasons – the predominance of Metro on much of the former British Rail local rail network on Tyneside and Wearside, and the long-distance, high speed focus of the East Coast Main Line (ECML).
- 4.34 The Metro is a fairly self-contained light rail system servicing passengers across the Tyne and Wear which originally opened in 1980, and is summarised in three key statistics:
  - 36 million passenger trips per year
  - 89 trains
  - 60 stations
- 4.35 The Metro has two lines, which are depicted in Error! Reference source not found.:
  - The Green Line runs between Newcastle Airport and South Hylton via Newcastle city centre, Gateshead and Sunderland.
  - The Yellow Line takes a looping route between St James and South Shields via Whitley Bay
- 4.36 In the Sunderland area the Metro system operates over track and infrastructure owned and operated by Network Rail. The South Hylton extension opened in 2002 and is electrified using Metro's 1500v DC overhead power standard. The section between Sunderland and Pelaw is shared with inter-city, regional and freight operators. There are nine Metro stations in Sunderland at: South Hylton, Pallion, Millfield, University, Park Lane, Seaburn, St. Peters, Stadium of Light and the City Centre. All the stations are managed by Metro apart from the Sunderland station which is shared with intercity and regional rail operators and managed by Northern. All other aspects of the section, including signalling and operating standards, are in line with normal Network Rail group standards. Nexus operates Metro services under a track access agreement with Network Rail, valid until 2032.
- 4.37 Since 2010, around £350million has been invested in the current Metro system through the Metro Reinvigoration Project. Track has been re-laid and new signal cables and troughing installed in order to accommodate modern communications systems for public address, CCTV and Customer Help Points. Stations have been modernised and escalators and lifts replaced across the network with more energy efficient models. The fleet of Metrocars has also been refurbished and there has been investment in safety critical systems such as the in-cab radio and traffic management systems.

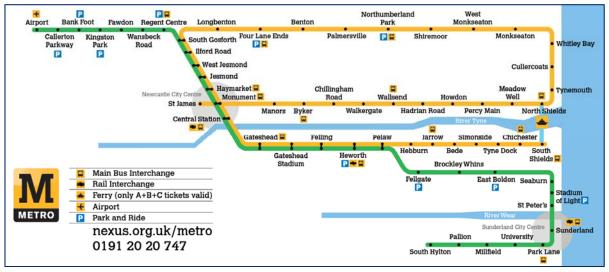


Figure 4.2: Map of the existing Metro Network (Source: Metro and Local Rail Strategy, 2016)

- 4.38 Regarding the heavy rail network, local rail services in the North East are provided by the Department of Transport as 'operator of last resort' under the Northern brand. The main railway station in Sunderland city centre is owned by Network Rail and managed by Northern Rail. The station is served by the Durham Coast Line which connects Tyneside and Wearside with Teesside. Between Newcastle and Sunderland, the route is shared by Metro and heavy rail services, and south of Sunderland heavy rail services run to Middlesbrough and beyond. Inter-City services to York and London Kings Cross are provided by Grand Central Railways and Virgin Trains East Coast. The route is also heavily used by freight trains. A new station serving Horden opened in June 2020. Heavier use of the line will be contingent upon re-signalling, increased line speeds and potentially greater station capacity at Sunderland to improve route capacity and reliability.
- 4.39 The Leamside line is a 21-mile disused rail corridor from Tursdale, County Durham, to Pelaw, near Gateshead. It closed in 1992 and 19 miles of track were lifted in 2012. A number of feasibility studies into its future use for freight, Metro and to provide additional capacity to the East Coast Main Line have been undertaken over the years but there are no definite proposals for it at present. Nexus will shortly be undertaking a series of potential Metro network extension studies which will include the Leamside corridor, as described in paragraph 4.41 below.

#### **Planned Provision and Funding**

4.40 Modernisation is vital to replace infrastructure which has been in use since the Metro system opened in 1980, including tracks and track beds, overhead line equipment (OHLE), cabling and structures. It is also needed to provide modern standards of accessibility, comfort and customer information to passengers.

- 4.41 The Metro Reinvigoration Programme is a government-funded £350m programme to modernise the system between 2010 and 2021 and is comprised of three phases. Phase 1 is now complete and involved provision of a ticketing and gating programme alongside the introduction of smart ticketing products. Phase 2 is currently under way, ensuring that tracks, buildings, systems and stations are maintained and renewed in the best possible condition. The funding of a new Metro fleet, which comprises part of phase 3 alongside network route extensions, is now assured with government offering £337m towards the cost of a new fleet of 42 trains. The first new trains will be in service in 2023, with the old fleet fully replaced by 2025. The fleet depot will be renewed on the existing Gosforth site to accommodate the new fleet.
- 4.42 Beyond 2021, further renewals will be required and Nexus is preparing a business case to submit to the government to obtain a further £210m of funding for the period 2021-2026 for the following key areas: civil engineering works; permanent way; signalling; level crossings; depot equipment; plant; mechanical and electrical; stations; power; capital maintenance; and ticketing and gating.
- 4.43 Since 2016, the Northern and Trans Pennine rail franchises that provide local passenger rail services in the area have been managed in partnership by the DfT and 'Rail North', a local authority grouping of which the NECA participated as a member of the North East Rail Management Unit (NERMU). In the longer-term the region is looking to more closely integrate local rail and Metro services with a common set of passenger standards and ticketing arrangements. It will be important to ensure that future funding is sufficient to support the delivery of strategic objectives related to a single Metro and local rail network. At the end of 2020, all rail services were operated on behalf of the Department for Transport by companies on a contractual basis rather than as a franchise, due to the collapse in passenger numbers resulting from COVID-19.
- 4.44 Regarding future expansion, the Metro Futures project is examining the potential of existing and disused local rail corridors combining with the Metro network to create a single Metro and local rail network, at a lower cost than new-build railways. In view of the route's potential, the Leamside Line alignment continues to be protected under CSDP Policy SP10. The Leamside Line's importance is captured in the draft Transport Plan for the North East, which identifies and supports the reopening of sections of the Leamside Line for Metro extension to IAMP, by 2029 and the remainder of the route, by 2035.
- 4.45 The Leamside Line rail corridor offers an opportunity to improve connectivity across Sunderland. The corridor extends south from the Pelaw area of Gateshead via Washington, Penshaw and Fencehouses and skirts the eastern edge of Durham City before connecting with the East Coast main line north of Ferryhill. Although lying disused for over twenty years, the route of the line remains in the ownership of Network

Rail and is relatively free from obstructive development, although the condition of the assets and structural infrastructure is not currently known to any great degree.

- 4.46 There are also a number of areas where the existing Metro network can be upgraded to create a more effective service:
  - Linking the Washington area to the Metro and local rail network to provide better public transport links with Sunderland city centre in particular.
  - Doxford Park is home to the city's biggest business park, Doxford International, a 51 ha site that provides 8,000 jobs. The area surrounding the site experiences peak-time traffic congestion which impacts upon the adjacent A19 trunk road. A route between Doxford Park and Sunderland city centre could utilise the former Hetton Colliery Railway alignment which was built to transport coal to the banks of the River Wear. Most of the route between Doxford and the city centre is free from development, however underpasses beneath Durham Road and Premier Road would need to be re-constructed, as well as a junction with the existing Metro network west of University.
- 4.47 Figure 4.3 shows an indicative future Metro and local rail network, and illustrates the relationship between the Metro, local and long-distance rail networks. Before these network expansions can take place, the feasibility of these options needs to be fully assessed. For example, the former rail corridors from South Hylton Metro Terminus to Penshaw / Leamside Line, and from Doxford International to the city centre, have been converted into strategic cycle / bridleway corridors including the Metro Cycle Route and the Walney to Wearside NCN-70. In addition, land ownership and existing development constraints will need to be considered and assessed to determine route suitability. The Council has undertaken a high level options review of the routes, stations and park and ride facilities as preparation for the draft A&D Plan<sup>16</sup>. Further feasibility work for routes will be undertaken for the preparation of the Publication A&D Plan.

<sup>&</sup>lt;sup>16</sup> Sunderland City Council: Safeguarding Routes, Stations and Park and Ride Facilities (December 2020) <u>https://www.sunderland.gov.uk/article/12801/Allocations-and-Designations-Plan</u>



Figure 0.3: Indicative Future Metro and Local Rail Network (Source: Nexus)

- 4.48 The CSDP policy SP10 safeguards the following disused railway alignments for future use:
  - Leamside Line; and
  - South Hylton to Penshaw

The draft A&D Plan further proposes to safeguard an alignment running from the existing Metro network to Doxford Park. However, in order to support the expansion of rail services and the reopening of disused lines, there is a need to plan for a number of potential station locations and park and ride schemes along all three routes to promote and support rail use as a sustainable public and freight transport option within Sunderland. Therefore, the following stations and park and ride schemes have been identified for safeguarding in the draft A&D Plan (Figure 4.4).

- Washington North
- Washington East
- Ryhope; and
- Doxford Park

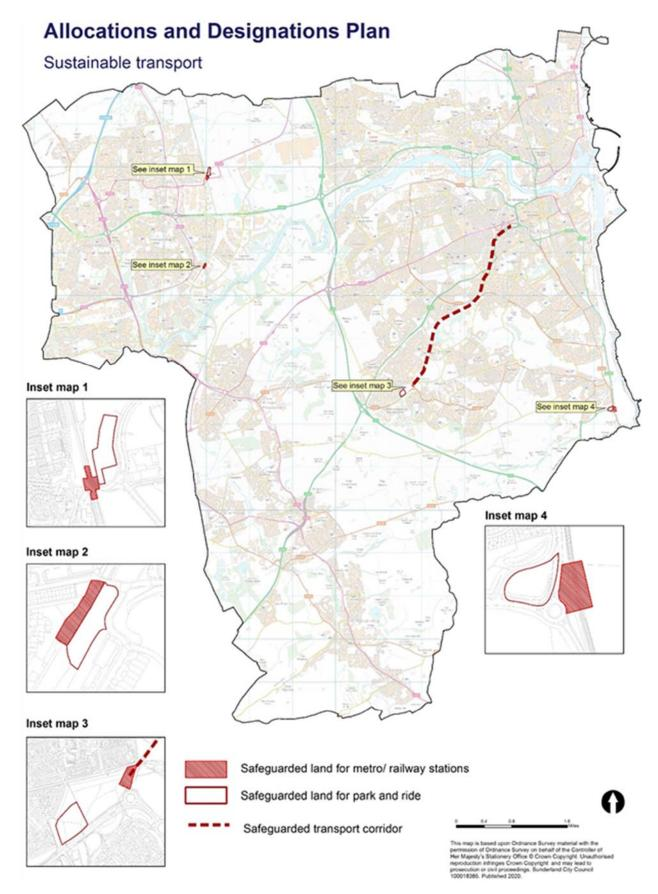


Figure 0.4: Draft A&D Plan Safeguarded Stations and Park and Ride Schemes (Source: Draft A&D Plan)

4.49 Sunderland City Council (SCC) is seeking to undertake a comprehensive redevelopment of Sunderland Railway Station on its existing site as part of our

ambitions for improvements to both the Metro and Heavy Rail network. A key regeneration project for revitalising the City Centre, it will also provide improved access to the Riverside Masterplan area and modernise this key gateway connecting the city to the rest of the UK. The project comprises of 3 phases commencing with a Southern Entrance redevelopment that has a cost estimate of £21.5m and will be funded via a combination of Transforming Cities Fund and other resources. The project also intends for a redevelopment of the station's Northern entrance and ultimately the reopening of redundant Platform space to provide capacity for future service pattern aspirations. The first phase of the scheme is planned to commence in the Autumn of 2021, with completion by Autumn 2022.

# Walking and Cycling

#### **Current Provision**

- 4.50 The Council is responsible for an extensive network of more than 225km of public rights of way and cycle lanes. Cycling levels have increased by over 8% per year since 2006. During the COVID19 pandemic, there has been substantial increases in the levels of cycling recorded across the country, and this is reflected in Sunderland. The pattern of annual growth which has been consistent since at least 2006 experienced a material uplift after March 2020. At the time of writing the full measure of this is still to be mapped, but this in tandem with the national Walking and Cycling Investment Strategy, introduces a substantial elevation to the need for developing comprehensively accessible and high quality cycle routes across the area. The social, health and environmental benefits of walking and cycling are recognised and valued in the CSDP, LTP and emerging North East Transport Plan and emerging Sunderland City Council LCWIP. Building upon the existing network of cycle routes, footpaths and bridleways, new provision is planned across the city.
- 4.51 The Council seeks to deliver appropriate and beneficial network development by exercising consultation in the development of strategic network plans and in project design. Consultations are carried out with Elected Members, statutory consultees for highway changes, national representative bodies such as the British Horse Society (BHS), Cyclists Touring Club (CTC), and Sustrans, as well as the Tyne and Wear Local Access Forum and localised interest groups. The city benefits from multiple national network routes including NCN Route 1 and 7 and Regional Cycle Network 11 and 70, and the England coastal path National Trail. Network development is geared towards growth in cycle trips for work, education, retail and recreational journeys.

#### **Planned Provision and Funding**

- 4.52 Available budgets for investing in the development of the cycle network have grown in recent years. The current political climate supports a substantial expansion of ambition and comprehensive network provision. It is difficult to apply fixed time scales for infrastructure delivery; however, network development has continued at a solid pace via external grants, agreements and expeditious use of existing budgets. Year on year the council has achieved considerable network expansion since 2013. ongoing investment and current bids for investment over the next few years are providing real quality change to the available network. The approach being deployed to cycle network development is resulting in very substantial improvements in access to work, and equally support recreational and 'better health' promoting physical activity.
- 4.53 The principles of cycle and public rights of way network development are set out in the Local Transport Plan (LTP) and its Rights of Way Improvement Plan (ROWIP). The LTP/ROWIP set out standards and connectivity requirements for current layouts and future development. They also set out an overarching approach to develop a strategic regional cycle network plan with neighbouring authorities, broken down to independently important sections to ensure best targeting of available budgets. Similarly, a strategic equestrian network plan is to be mapped, segmented and broadly costed. To this end, draft strategic cycle networks have been prepared in conjunction with all five Area Committees, who have supported and endorsed this approach, and development has commenced on a strategic equestrian network within the Coalfields area. The principles and content of LTP3 and its ROWIP are further developed in the draft regional Transport Plan for the North East.
- 4.54 Network Development funding comes principally from the Department for Transport, the Council's capital programme, externally sourced grants, development contribution of new or adapted infrastructure via s.38/s.278/2.106 agreements, joint working with Highways England, and highway creation and land transfer agreements. The working presumption is that all significant highway schemes and developments need to be accessible to and through by non-motorised modes, and suitable opportunities identified for inclusive improvements. Developer contributions for appropriate network adaptation and extension have been consistently secured, for example at the Enterprise Zone and housing and industrial development sites at East Washington, Houghton-le-Spring, East Rainton and Ryhope. The SSTC development stages including The Northern Spire Bridge (SSTC2) and SSTC3, and the Chapelgarth strategic plan are exemplars of suitably high quality cycle/pedestrian network expansion in association with development.
- 4.55 Significant external grants have been secured in the past from the Department for Transport, and design and delivery of strategic infrastructure and development

includes accessibility and permeability measures. During the 2015-16 c. 25km of routes were developed linking residential areas to the East Washington strategic employment development area. During 2016-17 a substantial phase one expansion of the city centre cycle network was developed. During 2017-18 important new connections were built north to the South Tyneside boundary on the A184 and A1018. Through 2019-2020 substantial new connections are being built from the South Coalfield's area east to Murton to provide railway gradients to the city centre, Ryhope to Sunderland centre, and other routes across the city. During 2020, bold experimental routes have been set due to COVID19 and the demand for reallocation of highway space, and significant additional routes are the subject of expressions of interest and bids to sources of funding such as the Transforming Cities Fund and Emergency Active Travel Fund.

- 4.56 The IDS for the SSGA has identified that improvements to existing cycling routes are required, together with works to improve linkages with the nearby cycle network, and full cycle permeability within the new development sites. All cycle routes/improvement should be implemented as part of the development and be funded by the developer. For the SSGA a masterplan of prospective routes has been mapped and has been delivered on at Cherry Knowle phase 1 and is incorporated in the plans for Chapelgarth.
- 4.57 The SSTC is delivering full pedestrian/cycle permeability in phase 2/bridge construction and is in the designs for phase 3. The Enterprise Zone phase 1 has been delivered, and phase 2 is delivering substantial pedestrian/cycle network connectivity. Development planning for IAMP has included consultation to connect to existing and provide valuable new routes.
- 4.58 Three strategic transport corridors have been identified for long term development of cycle routes including the A690, A1018 and A19. Joint working with Highways England means that during 2017 all Non-Motorised Users (NMU) crossings of the A19 are being designed or considered for designs to improve safer permeability for cycles and equestrians, including conversion upgrade of the east side footway of the A19 Hylton Bridge, the Herrington accommodation bridge, and the Burdon Road bridge by the SSGA Chapelgarth site. These developments will transform cycle/equestrian permeability, unlocking sustainable travel options and bolstering rural economic diversification. Enabling cycle use of an improved A19 Hylton Bridge east side footway will promote affordable sustainable employment access from West Sunderland and the South Sunderland Growth Area to East Washington.
- 4.59 The Council wishes to promote sustainable and active travel for environmental, health and land use planning purposes. For example, the regenerated Vaux site is anticipated to generate 2,400 jobs but sustainable travel improvements at St Marys Way, through SSTC 2+3 in conjunction with extensions to the city centre cycle network, will

significantly mitigate the need for parking provision on the site. Work with the University of Sunderland on travel planning aims to promote and enable non-motorised travel between campus sites. The Council has delivered a workplace travel planning programme with larger employers across the city for several years.

- 4.60 The Council wishes to promote sustainable travel and aims to improve the connectivity of the City by encouraging reductions in trip distances and supporting trips by cycling, this is reflected in the CSDP strategy. The policy on planning obligations also seeks to ensure that local walking and cycling improvements are secured through planning obligations where they meet the statutory tests set out in the Community Infrastructure Levy Regulations 2010 (as amended).
- 4.61 As part of the Council's ambitions to promote more walking and cycling a new pedestrian and cycle crossing across the River Wear is planned at Riverside Sunderland. The structure will connect the former Vaux Brewery site to the Sheepfolds area, providing a sustainable connection between the city centre and the Riverside regeneration area whilst standing at a height that will ensure that river-use will not be restricted. The estimated cost of delivering the project is around £31 million and it is currently proposed to be completed in 2023.
- 4.62 Subject to further feasibility work around the strategic sites of Washington Meadows and Riverside Sunderland, there is likely to be a requirement to add schemes to the infrastructure schedule outlined in section 7 of this report. A number of cycling and walking schemes have been identified as aspirational or desirable schemes that the Council would like to deliver.

# The Port of Sunderland

- 4.63 The Port of Sunderland covers 106 hectares has been operational for over 150 years and is the UK's second largest municipally owned port. Located close to Scandinavian and continental European sea routes, it provides cargo handling, warehousing and distribution services. The Port includes significant maritime infrastructure assets including a sheltered artificial harbour, deep water quays with 24/7 access to the open sea; an extensive impounded dock system; cargo handling facilities; along with ship repair, dry dock and marine engineering facilities.
- 4.64 Access to the port by road is not currently well-related to the strategic road network. The creation of the A1018 Southern Radial Route in the early 2000s improved connectivity to the A19 and the south but connectivity to the west and north remains via inadequate local roads. The Sunderland Strategic Transport Corridor Commercial Links scheme will address this by providing a new access into the port.
- 4.65 In 2015, improvement works to the railway line into the port were completed, enabling the line to be re-commissioned and allowing up to five trains a day to operate into and out of the port, thus increasing freight operations to and from the port.

4.66 The CSDP aims to improve the connectivity of the City through the reinvigoration and future development of the Port of Sunderland, and this is reflected in the CSDP strategy. A total of 8.3 hectares of the port has also been designated as an Enterprise Zone and will benefit from enhanced capital allowances. The site will focus on manufacturing, storage and distribution particularly for offshore renewables energy, marine industries such as cabling and export focused sectors which make the most of the location of the port. Further details are available on the North East LEP website.

# Energy

## **Current Provision**

4.67 The electricity industry in England is divided into four main sectors:

- The generators, who own both the large power stations and smaller renewable generators. The generators produce electricity from a variety of fuel sources.
- The transmission companies, who own and operate the 400kV and 275kV transmission network that links the major power stations and transports electricity in bulk across the country. National Grid Electricity Transmission is responsible for the transmission network in England and Wales.
- The distribution companies, who own and operate the lower voltage electricity network, connecting the smaller power stations and the national grid to every electricity customer in Britain. This is comprised of overhead lines and cables at 132kV and below.
- The electricity suppliers, who buy the electricity produced by the generators, sell that electricity to their customers and pay the network operators for the transportation of that electricity across their networks.
- 4.68 In this region, the main supplier of electricity is Northern Powergrid (NPG) whose network consists of around 91,000km of overhead lines and underground cables, and more than 31,000 substations.
- 4.69 Northern Powergrid publish information regularly on their website, both in terms of the current configuration of their electricity system and also the future requirements. Northern Powergrid encourage all of their customers, stakeholders and interested parties to access this information, which is located on their website<sup>17</sup> .Of particular interest (and which are referenced on this network data section of the Northern Powergrid website) are:

<sup>&</sup>lt;sup>17</sup> www.northernpowergrid.com/network-data

- Long Term Development Statement updated in May (minor) and November (major) each year, with details of all Northern Powergrid's 33kV, 66kV and 132kV assets, networks and future plans.
- **Demand & Generation Heat Maps** updated monthly, which provide details on availability of capacity to connect both demand and generation on Northern Powergrid's network.
- Embedded Capacity Register (ECR) updated monthly, which provides details of all distributed energy resources connected to Northern Powergrid's network >1MW.
- Auto Design Tool a tool developed by Northern Powergrid to provide insight to the best locations to connect to Northern Powergrid's low voltage network.
- Distribution Future Energy Scenarios (DFES) updated annually, which provides information on a range of planning scenarios of how demand and generation may be implemented within Northern Powergrid's networks in the future, paying particular attention to electric vehicles, heat pumps, solar PV generation and other Low Carbon Technologies (LCTs).
- 4.70 As part of the DFES, Open Data Institute (ODI) Leeds (in conjunction with Northern Powergrid) has developed a visualisation tool for users to explore different future energy scenarios, LCT take up rates, per local authority region, per year (and a wide range of other variables) located on the following website: <u>https://odileeds.github.io/northern-powergrid/</u>
- 4.71 Gas is distributed nationally via the high pressure National Transmission system to a series of Local Distribution Zones (LDZs). There are eight Gas Distribution Networks (GDNs) currently owned by four companies, which each cover a separate geographical region in Britain. In addition, there are a number of smaller networks owned and operated by Independent Gas Transporters (IGTs) most but not all of these networks have been built to serve new housing.
- 4.72 The LDZs are operated by Gas Distribution Operators (DOs). The gas supply companies pay National Grid Transmission and the DOs a tariff for the use of the gas networks for access to their end-customers. The key groups of organisations are currently:
  - Producers Provide gas at Terminals around the country
  - Gas Transporters Own, operate and maintain the physical assets (pipes, plant and equipment) used to transport gas from the terminal to the consumer
  - Shippers purchase gas from producers, pay Transporters to move it to consumers, and sell gas to consumers
  - Metering Organisations own the meters

- 4.73 Operating under the Gas Act 1986, the Distribution Operators have an obligation to develop and maintain an efficient and economical pipeline system and to comply with any reasonable request to connect premises, provided that it is economic to do so.
- 4.74 Northern Gas Networks (NGN) owns and manages a gas distribution system of 37,000km supplying gas to 2.6m users. NGN is the gas transporter that owns and operates the Gas Distribution Zone network in Sunderland, although there are also a number of Independent Gas Transporters that operate within the City. NGN does not supply gas but provides the networks through which it flows. The NGN infrastructure in Sunderland is extensive, covering the major conurbation and many of the smaller towns & villages. See figure 4.4 for a map of coverage.
- 4.75 NGN publishes a Long Term Development Statement (LTDS) annually. This document provides a ten-year forecast of transportation system usage and likely system developments that can be used by companies contemplating connecting to the gas network, entering into transport arrangements, or wishing to identify and evaluate opportunities. For more information on the Long Term Development Statement, please visit the following webpage:

http://www.northerngasnetworks.co.uk/document/long-term-development-statements/

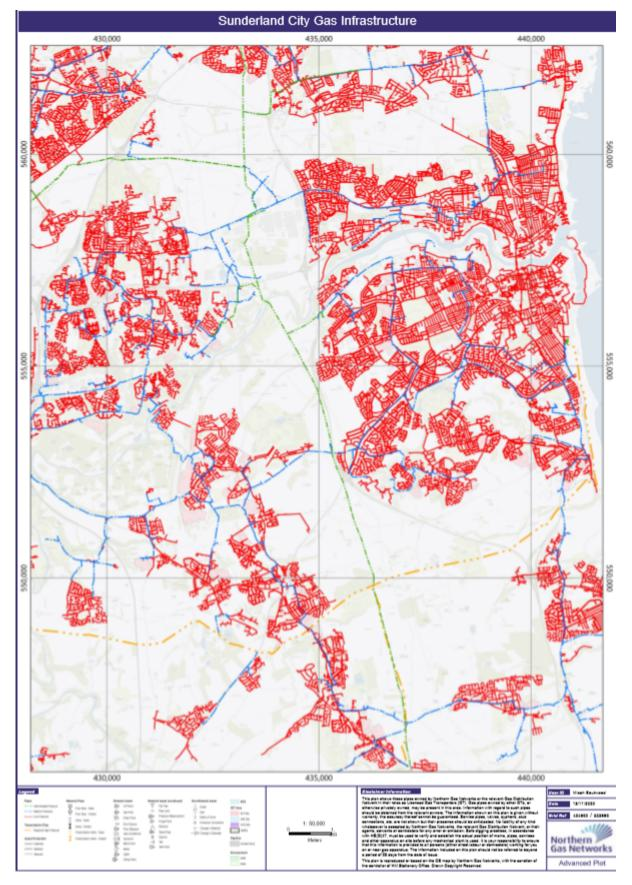


Figure 0.5: Gas Distribution Network in Sunderland (Source: Northern Gas Networks, 2020)

#### Planned Provision and Funding

- 4.76 In December 2014, the Government published a new practical guide for housebuilders on the provision for utilities<sup>18</sup>. The document set out what developers and utilities companies should expect from each other when providing appropriate utilities to bring forward future development. Whilst targeted at housing developers it is relevant to all kinds of development.
- 4.77 Northern Powergrid (NPG) publishes a demand availability map that provides information on the network's capability to connect large-scale developments to major substations. They also provide an online service that differentiates between connections for single dwellings through to larger strategic developments.
- 4.78 All costs associated with the connection to the existing gas network and works downstream of this are generally fully funded by the customer (either the consumer, developer, consortium, etc.). If it is necessary to reinforce the network upstream of the connection point, an Economic Test is applied to these costs (based principally on the size of the load and the nature of the upstream network), the result of which being that none, part, or all of the upstream reinforcement will be funded by NGN. However, "Connections" is a competitive arena and other parties are also able to provide the downstream infrastructure. These can be either <u>Utility Infrastructure Providers (UIPs)</u> who will install the pipes to the appropriate standards and then pass ownership to NGN, or Independent Gas Transporters who will install and subsequently own the infrastructure.
- 4.79 NGN is subject to regulation from OFGEM who approve business plans along with incentives and outputs agreed within eight year price control periods. Rather than speculative investment to anticipate future demand, development of the network is based on customer requests for new connections and also considers potential growth published in local authority development plans. NGN generally looks at specific development proposals to understand the implications and costs of new connections to their existing network. Any view beyond a five year time horizon is based on more uncertainty. In developing new connections, any connections that require crossings of major watercourses or major highway routes are generally more difficult, and therefore more expensive.
- 4.80 As well as costs of new infrastructure to supply gas to areas of new development, another potential area of cost is the diversion of existing gas pipes that run through proposed development sites. These costs are generally fully funded by the customer (either the consumer, developer, consortium, etc.). The cost of diverting the higher

<sup>&</sup>lt;sup>18</sup> Better connected: a practical guide to utilities for home builders – available for the following website: <u>https://www.gov.uk/government/publications/better-connected-a-practical-guide-to-utilities-for-home-builders</u>

pressure gas mains can have a much more significant effect on the economic viability of a development.

# **Communications**

## **Current Provision**

- 4.81 Due to its relatively urban nature, the whole of Sunderland is generally well-connected for the main types of digital communications technology (telephone, internet and mobile telephony).
- 4.82 Openreach owns and looks after the fibres, wires and cables that connect the country through telephone and broadband. Openreach is a subsidiary company of BT Group, but is operated independently. They work on behalf of over 560 service providers (such as Sky, TalkTalk and BT) to maintain the physical network covering 30 million customers.
- 4.83 The main cable service provider in the UK is Virgin Media and the current maximum speed available to their customers is 200Mbit/s.
- 4.84 There are currently four main mobile phone operators in England:
  - 3 / Three
  - EE (formed through the merger of Orange and T-Mobile)
  - O2 (the trading name of Telefónica UK Limited)
  - Vodafone.
- 4.85 Vodafone and O2 formed a joint venture partnership known as Cornerstone Telecommunications Infrastructure Limited (CTIL) in 2012 to manage the network of sites for both companies to create a single, consolidated grid. This has resulted in efficiencies of cell site deployment and the operation of the network infrastructure.
- 4.86 EE are now owned by BT, but continue to operate as an independent business, retaining the brand name.
- 4.87 Sunderland generally has good coverage of the mobile phone network, although there are variations that can be influenced by localised factors such as trees and buildings. Fourth Generation (4G) mobile phone coverage was launched in the city in 2013 and the latest research by the Which Consumer Group<sup>19</sup> suggests that the city has one of the best availabilities of a 4G signal in the UK. Sunderland was ranked third in the top five cities for 4G coverage (79% of the city has coverage).
- 4.88 Further improvements to mobile phone connectivity have been made in 2019/20 with the launch of fifth generation (5G) mobile phone coverage across the UK and in

<sup>&</sup>lt;sup>19</sup> Which and OpenSignal research 2017 – more information available on the Which Consumer website at <u>www.which.co.uk/reviews/mobile-phone-providers/article/which-uk-cities-get-the-best-4g-signal</u>

Sunderland. Sunderland is well underway with its project to roll out 5G coverage, designed to deliver superfast internet connectivity to schools, community rooms and businesses across the city.

4.89 The level of growth across Sunderland is unlikely to be constrained by the provision of suitable digital communication infrastructure.

#### **Planned Provision and Funding**

- 4.90 The 'Digital Durham' programme is a £25 million initiative to transform broadband speeds for residents and businesses across County Durham, Gateshead, Sunderland and Tees Valley, and is being delivered by Durham County Council and BT Openreach. All the councils in the programme area are working together with Broadband Delivery UK to improve access to broadband services in areas which would otherwise miss out. Digital Durham aims to provide homes, businesses and communities with access to fast, fibre broadband across the area.
- 4.91 The Government has worked with Openreach and the Home Builders Federation (HBF) on an agreement which aims to deliver superfast broadband connectivity to new build properties in the UK. The deal will mean that fibre based broadband is offered to all new developments registered to be built from 5th February 2016 onwards, either for free or as part of a co-funded initiative. For developments of 100+ units, Fibre to the Premises (FTTP) will be provided for free. From November 2016, it became free for all new housing developments of 30 or more homes.
- 4.92 Openreach provides a developer's handbook which provides a guide on how to provide a network across a development that is suitable for communication services for future occupants, providing information on matters such as laying ducts under carriageways and wiring homes for broadband.
- 4.93 BT has an obligation to provide telephone connectivity to new developments. The main constraint in relation to broadband is the location of existing telephone exchanges and cabinets. New development set out in the CSDP and draft A&D Plan will be linked to the national broadband and telephone network on a site-by-site basis by the developer of the site. Openreach recommends that sites are registered with them at least nine months before first occupancy date. For many sites Openreach will be recommending FTTP technology, and nine months is the lead time for this technology.
- 4.94 Improvements to the mobile phone network are undertaken on a reactive basis to network congestion, rather than on a proactive basis in line with the development of new houses. For business users of the mobile network, companies that are relocating to a new area can put a request into the operators for additional provision. Additional service can be provided in two main ways: distributed antenna systems; or 'small cells'. Small cells are the cheaper option and are installed within buildings and hooked up to

the physical broadband line but provide signals for mobile phones to use. Distributed antenna systems are more costly and are being used less frequently. For short periods of high demand, such as music concerts, certain types of masts can be remotely reorientated to provide additional capacity within a given area.

4.95 Sunderland was named the Smart City of the Year 2020, for its accomplishments and vision for digital connectivity. The city has also been awarded government funding of £4.5 million to roll out 5G infrastructure within the city centre at the Riverside strategic site. Further to the development of the Riverside Sunderland SPD and further feasibility work, communication infrastructures identified as essential or desirable to the strategic site's delivery, will be identified in future updates to the IDP schedule. This process would be mirrored for Washington Meadows strategic site, should the need for communication infrastructure be identified in the SPD and IDP.

# Water Supply and Waste Water

#### **Current Provision**

- 4.96 In the north east, Northumbrian Water Limited (NWL) supplies both potable and raw water, and collects, treats and disposes of sewage and sewage sludge, serving 2.7 million people, which includes the residents of Sunderland.
- 4.97 NWL has a duty to develop and maintain an efficient and economical system of water supply and treatment within its area. Ofwat regulates prices and levels of customer service, while the Drinking Water Inspectorate monitors drinking water quality and the Environment Agency covers environmental protection. Customers' interests are represented by the Consumer Council for Water.
- 4.98 The city's water comes from NWL reservoirs located outside of the borough boundary and boreholes that tap into the magnesian limestone aquifer.
- 4.99 NWL is also responsible for providing, improving and extending the public sewerage system and dealing with the contents of these sewers by means of sewage treatment works. Sunderland is served by three waste water treatment works at:
  - Hendon;
  - Washington; and
  - Sedgeletch.

### **Planned Provision and Funding**

4.100 NWL has a duty to provide fresh water for domestic purposes and to take and treat foul water (sewage) from domestic uses (see the Water Industry Act 1991 for more information). NWL has a statutory duty to prepare and maintain a Water Resources Management Plan (WRMP), which must demonstrate how they can maintain the balance between supply and demand over the next 25 years.

- 4.101 If a development requires a new water main or sewer, the developer may ask the water or sewerage company to install the pipework. When this is required for domestic purposes (cooking, cleaning or sanitary facilities), it is known as requisitioning. Alternatively, they may choose their own contractor to do the work, which is known as self-lay. The water company will take over responsibility ('adopt') for self-laid water mains that meet the terms of its agreement with the developer or self-lay organisation that carries out the work. Where a developer has constructed the sewerage system themselves using contractors, they can invite the water and sewerage company to adopt, using section 104 of the Water Industry Act.
- 4.102 Water mains are generally installed as and when required usually in association with new development. Network reinforcement to provide, extend or modify the existing water and sewerage networks to accommodate new development is funded through infrastructure charges applicable for first time connection of premises to a public water supply or to a public sewer for domestic purposes. These costs are met by developers and by customers in such premises.
- 4.103 The water industry operates on five-yearly cycles called Asset Management Plan (AMP) periods. Prices are set by Ofwat at the beginning of each period, following submissions from each company about what it will cost to deliver their business plans.
- 4.104 The current Asset Management Plan (AMP7) for NWL covers the period April 2020 to March 2025, and details projects that are required to maintain and upgrade the network. As part of the business plan preparation process, NWL considers a number of different data sources to compile its business case. This includes population projections based on its drainage areas, growth information provided and outputs from its drainage area studies.
- 4.105 Northumbrian Water have indicated that there are no capacity issues in relation to their network. Representations received to the Riverside SPD consultation, reflect this position and acknowledge that development of the Riverside in accordance with the Masterplan, can be accommodated on the existing network.<sup>20</sup>

| Sources of information and additional reading |  |  |  |
|---|--|--|--|
| Transport                                     |  |  |  |
| Metro and Local Rail Strategy 2016 – Nexus    |  |  |  |

<sup>&</sup>lt;sup>20</sup> Sunderland City Council, Riverside Sunderland Supplementary Planning Document Consultation Statement

Sunderland Bus Network [ONLINE] https://assets.goaheadbus.com/media/cms page media/2884/Sunderland%20Network% 20Map%20web.pdf https://www.simplygo.com/environment/ http://www.nexus.org.uk/news/item/bold-ambitions-metro-and-local-rail-services North East Combined Authority (December 2016), Our Journey, A 20 year Transport Manifesto for the North East Combined Authority http://www.northeastca.gov.uk/what-we-do/transport Transport Plan for the North East 2020) (November https://www.transportnortheast.gov.uk/wp-content/uploads/2020/11/Full-Transport-Plan.pdf Capita for Sunderland City Council (April 2017), Sunderland Local Plan Initial Assessment of Transport Impacts Capita for Sunderland City Council (April 2018) Assessment of Transport Impacts Addendum (16 April 2018) and Assessment of Transport Impacts -Addendum Two (19 April 2018) Sunderland Local Plan Assessment of Transport Impacts: Addendum October 2020 Sustrans Walking and Cycling Charity [ONLINE] http://www.sustrans.org.uk/ The Port of Sunderland [ONLINE] http://www.portofsunderland.org.uk/ Energy Northern Powergrid [ONLINE] http://www.northernpowergrid.com/ Northern Gas Networks [ONLINE] http://www.northerngasnetworks.co.uk/ https://www.northerngasnetworks.co.uk/document-library/ Communications

Openreach, 'How to Build a Fibre network, Developer's Handbook': <u>http://www.newdevelopments-</u> <u>openreach.co.uk/resources/site1/General/Downloads/9203\_FIBRE\_network-hbook-06-</u> <u>PHME75245.pdf</u>

Digital Durham [ONLINE] http://www.digitaldurham.org/about-digital-durham/

#### Water Supply and Waste Water

Northumbria Water [ONLINE] https://www.nwl.co.uk/

# **5 Social Infrastructure**

# **Education Overview**

- 5.1 The local authority has a duty to ensure there is sufficient capacity and a high quality of educational provision for primary, secondary and special educational needs (SEN) children and young adults, as well as an early years provision (EYP).
- 5.2 Basic need funding is given to local authorities by Central Government each year to ensure there are enough school places for children in their local area. It is allocated on the basis of a comparison of forecast pupil numbers with school capacity, with shortfalls in capacity attracting funding. The allocations for the period 2021/22 indicate that Sunderland will receive £3440,446.

# **Special Education**

#### **Current Provision**

- 5.3 There are three Primary Special Schools catering for children with special educational needs and disabilities. The schools provide specialist support for autism, behavioural difficulties and moderate learning difficulties:
  - Columbia Grange School,
  - North View Academy,
  - Sunningdale School.
- 5.4 There are three Secondary Special Schools in Sunderland:
  - Barbara Priestman Academy,
  - Portland Academy, and
  - The New Bridge Academy
- 5.5 In September 2020 Harry Watts Academy, a new special school, opened in Sunderland catering for pupils aged 5 – 16 with Autism. Initially operating from Washington, the school will move to its permanent site in North Sunderland In 2021
- 5.6 The location of existing special education facilities is shown in Figure 5.1, this shows that provision broadly correlates to population centres across the city, although there is no provision in Houghton-le-Spring.

Additionally, there are a number of specialist units based on mainstream school sites catering for a range of SEND needs.

#### Planned Provision and Funding

5.7 The Local Authority is responsible for admissions, determined by the individual child's Education, Health and Care Plan Statement of Special Educational Need.

5.8 There is no expansion anticipated as a result of the level of growth set out in the CSDP and draft A&D Plan, any increased demand will be related to individual's needs.

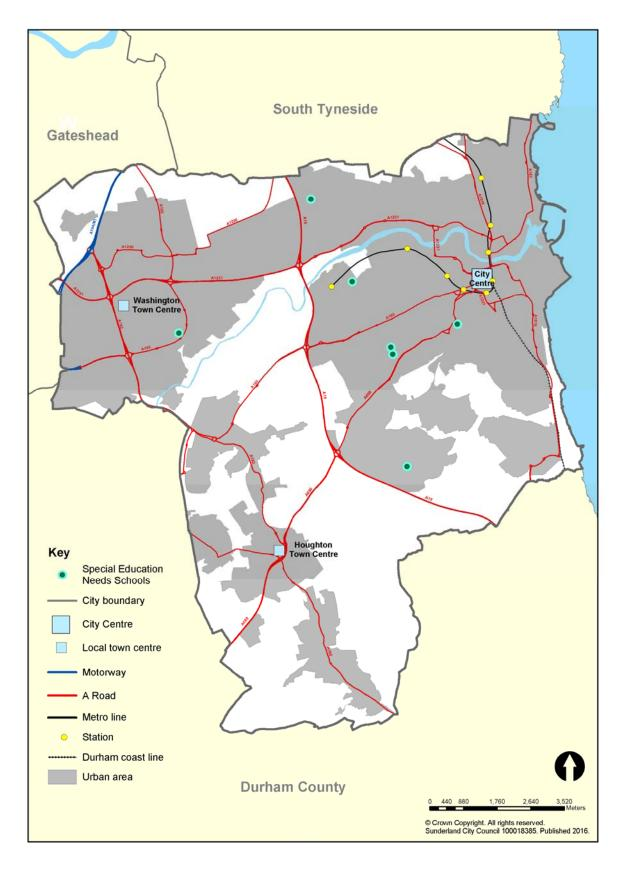


Figure 5.1: Map of Existing Special Schools in Sunderland (Source: SCC, 2020)

# **Primary Education**

#### **Current Provision**

- 5.9 Sunderland currently has 83 schools catering for primary aged children (4-11), this is made up from a combination of maintained schools, academies and faith schools. The location of current Primary Schools is depicted in Figure 5.2.
- 5.10 Between 2010 and 2016 the number of required primary school places in the city steadily increased, with new school places created to ensure sufficient supply existed to meet the increased demand. Since 2016, in line with national trends, Sunderland has seen a decline in the number of pupils commencing primary education. In the period 2016/17 2019/20 the average year reception group size in the primary sector was 3030 places, a reduction on the average of 3,175 in for the period 2013/14 2015/16.
- 5.11 There also remains an ongoing need for increased places for children with Autism. There is currently one primary school and one all through school providing specialist provision and support for children aged 5 – 11 with Autism requiring a specialist curriculum. The City also has two Autism units attached to a mainstream primary school, with The Treehouse at J.F.K Primary School opening in January 2021 to add to provision already offered at Usworth Colliery School.
- 5.12 As of the academic year 2020/21, there are 3,509 places in each year group, which equates to a total primary capacity of 24,567 places for primary-aged children across all areas. The number of places across all age ranges in each area is as follows:
  - North Sunderland 4,760
  - Coalfield 4,165
  - Washington 4,760
  - South Sunderland 10,178
  - Urban Core North Sunderland and South Sunderland school places will accommodate provision for the Urban Core.

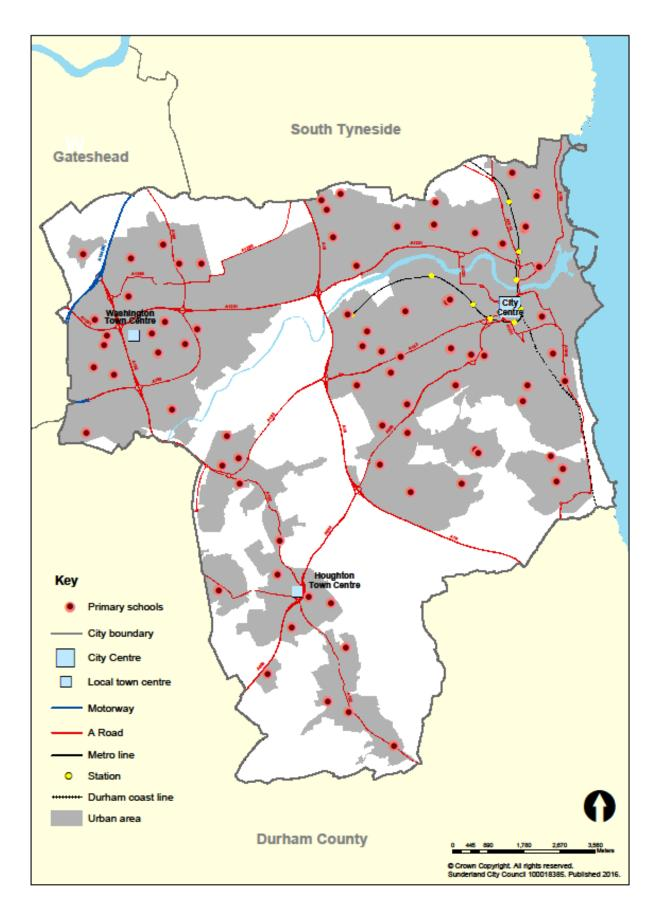


Figure 5.2: Map of Existing Primary Schools in Sunderland (Source: SCC, 2020)

#### Planned Provision and Funding

- 5.13 Between 2020 2025 Sunderland Council will replace four primary schools across the city.
  - Willow Fields Primary School;
  - Sunningdale Primary School
  - Hetton Primary School; and
  - Thorney Close Primary School.

The new builds will replace existing schools identified as being in poor condition or in areas where demand for school places is projected to increase.

- 5.14 The Council has an allocation of Basic Need funding over the 2021/22 of £3,440,444. Basic Need funding is to provide sufficient school places to meet demand, including at secondary, special, Voluntary Aided (VA) schools, academies and free schools. Voluntary Aided (VA) schools receive funding from the diocese for repairs and maintenance and major capital projects. Academies are provided with individual grants by DFE.
- 5.15 New housing development results in an increase in children in that locality above that predicted through analysis of birth rates; this has implications for the City in planning sufficiently for school places. The size and nature of a development will impact on the number of new children requiring a school place. It is anticipated that an average three bedroom new dwelling will accommodate 0.24 primary aged children, on this basis a 900 home development would typically require a one-form entry primary school to meet the additional demand in that area.
- 5.16 When considering development proposed in the CSDP and draft A&D Plan against the current number of primary places across Sunderland, there will be insufficient places to meet the needs of the wider development in some locations. In certain areas of the city there are schools with current and projected future surplus places. In assessing the need for new provision as a consequence of new housing proposals, existing places are considered before either the expansion of an existing school or the development of a new school.
- 5.17 The cost of expansion depends on the required works but an average 105 place extension to an existing primary school currently costs between £900k to £1.4 million. A two-form entry new build providing 420 places costs in the region of £7 to £9 million. These figures exclude any cost for buying the land required and provision of ICT, furnishings, equipment and revenue costs
- 5.18 Areas where additional places are anticipated to be required are set out in the infrastructure schedule, together with estimated costs. The Council has also published an Education Assessment as part of the evidence base for the draft A&D Plan which provides further details.

#### South Sunderland Growth Area

5.19 New development set out by the CSDP is predicted to yield around 650-730 primary aged children in this area. This is in addition to anticipated yield from Mill Hill/Leechmere/Burdon Lane and current Doxford Park provision. In 2021 two existing schools in the SSGA were expanded, creating an additional 210 primary places. A new 1.5-2 form entry school to meet the needs of this development is also planned. New development sites within the same catchment area of SSGA will also require additional places, which can be accommodated by extensions to existing schools in the area

#### Coalfield

5.20 New development set out by the CSDP and A&D Plan is predicted to yield enough primary aged children to require an expansion of an existing primary education facility to create 210 additional places; and expansion in another existing primary education facility to create 70 additional places. It is considered that the planned expansion of Newbottle Primary School will meet the need for a proportion of this demand alongside an extension to a primary school in the Hetton area.

#### Washington

5.21 New development set out by the CSDP and the potential 'Washington Meadows' site in the draft A&D Plan, is predicted to require further expansion of an existing primary school to accommodate the increased demand on facilities, particularly in Washington North and Washington South.

#### Sunderland North

5.22 The 2021 relocation and expansion of Willow Fields Primary School will result in up to 175 additional places for the area in each year group, with the relocated school more appropriately located to meet the needs of new housing requirements. Further increase of capacity is projected to be required to meet the needs of city centre and coastal developments

#### Sunderland South

5.23 A 210 place primary school is planned within the locality of the "Groves Development" to meet needs. Further capacity will be required to meet the demands of the Riverside/ City Centre developments, Sheepfolds and surrounding areas.

#### Urban Core

5.24 New development within this area is expected to create a need for additional places. The Urban Core does not contain any schools within it; however, it is anticipated that schools outside the area, within the catchment of development can assist in meeting shortfalls in places.

# **Secondary Education**

#### **Current Provision**

5.25 There are several different types of secondary schools serving approximately 15,500 pupils across Sunderland, the location of existing Secondary Schools is depicted in Figure 5.3.

#### **Community Secondary Schools**

5.26 There is one school of this type in Sunderland: Hetton which is a comprehensive school for girls and boys aged 11-16, where children can be admitted regardless of aptitude or ability.

#### Voluntary Aided (Roman Catholic) Secondary Academies

5.27 There are three schools of this type in Sunderland. St Anthony's Girls' Catholic Academy provides for girls aged 11-18, St Aidan's Catholic School provides for boys aged 11-18 and St Robert of Newminster RC School provides for both boys and girls aged 11-18. (St Aidan's Catholic School and St Anthony's Girls' Catholic Academy are also academies). All schools are comprehensive, and the governing body for each school sets the admission criteria and allocates places.

#### Voluntary Aided (Church of England) Academy

5.28 There is a single school of this type: the Venerable Bede Church of England Academy provides for both boys and girls aged 11-16. The school is comprehensive, and the governing body sets the admission criteria and allocates places.

#### Academies

5.29 There are 13 schools of this type in Sunderland. Academy 360 provides for girls and boys ages 4-16. Biddick Academy, Castle View Enterprise Academy, Farringdon Community Academy, Kepier Academy, Oxclose Community Academy, Red House Academy and Sandhill View Academy provide for girls and boys aged 11-16. Monkwearmouth Academy (part of Wearmouth Learning Trust) now includes Monkwearmouth Sixth Form College - in September 2016 they took their first cohort of Post 16 students. Southmoor Academy took their first intake of Year 12 students in September 2014. All of the Academies are comprehensive, and the Trust Boards will set the admission criteria and allocate places.

#### Free Schools

5.30 There are two schools of this type: Christ's College (formerly Grindon Hall Christian School) provides for girls and boys aged 4-18. It is a comprehensive school and the governing body sets the admission criteria and allocates places. In addition to Christ's College, there is now another Free School in Sunderland – The Beacon of Light School – an alternative provision for 13 to 16 year olds. A new Autism free school opened in September 2020 in Sunderland North, providing education for boys and girls aged 5-16.

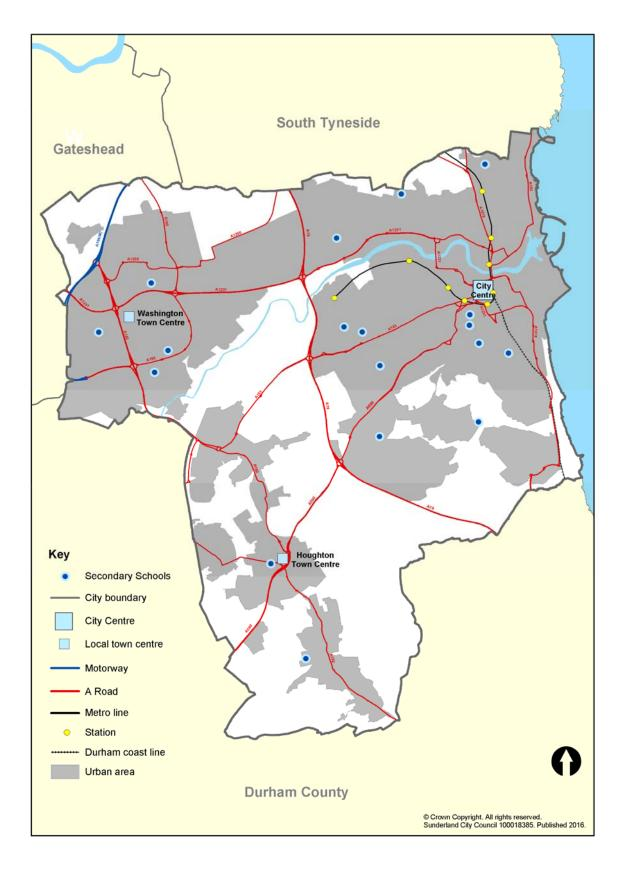


Figure 5.3: Map of Existing Secondary Schools in Sunderland (Source: SCC, 2020)

#### **Planned Provision**

5.31 The birth rates which have impacted on primary places are projected to reduce the current supply of surplus spaces in secondary schools. It is anticipated that there will

be a requirement for secondary school extensions in the Coalfield Area, South Sunderland, Washington and Sunderland North.

# **Tertiary Education**

- 5.32 Tertiary education includes further education (FE), as well as higher education (HE), providing A levels, vocational courses and degrees. It is provided in Sunderland through a Sixth Form College (Sunderland College), and a number of School sixth forms.
- 5.33 Sunderland College provides further and higher education courses to around 6,300 part-time learners and approximately 4,800 full-time students across four campuses:
  - City Campus
  - Bede Campus,
  - Washington Campus; and
  - St. Peter's Campus.
- 5.34 The new 135,000 sq. ft City Campus opened in September 2016, and as a result courses provided from the former Hylton Campus moved to the City Campus.
- 5.35 The University of Sunderland provides undergraduate and postgraduate degree courses to students across three campuses in Sunderland, London and Hong Kong. Student numbers are circa 19,500<sup>21</sup> comprising, 9,863 on-campus students, plus 2,557 at the London campus and 454 at the Hong Kong Campus. 751 students study at partner colleges and 1,174 students are independent learners. 4,382 students are studying courses in their own countries as a result of transnational partnerships. The University of Sunderland Hong Kong Campus opened on 2<sup>nd</sup> March 2017 providing space for 1,000 students to study both undergraduate and postgraduate programmes. The University has had a regional office presence in Hong Kong for 16 years, however this newly acquired campus represents a significant step towards the longer-term development ambitions of the University in the South East Asia region.
- 5.36 The University has grown and developed over recent years not only through the ethos of shared institutional values and ambitions, but also by embracing four key beliefs which continue to influence the University's thinking and behaviour.

#### Place shaping

The University's engagement with the business community is outstanding and the Hope Street Xchange is the University's new centre for enterprise and innovation, which incorporates the North East's only Fablab. The centre provides a gateway for business and entrepreneurs to access support they need to grow and succeed.

<sup>&</sup>lt;sup>21</sup> Source: University of Sunderland Facts and Figures 2018/19 enrolment table

#### Widening Participation

5.37 The University has a deep-rooted belief in widening participation and providing access for everyone with the ability to benefit from higher education. As a consequence, the University is renowned for its welcome, supportive and nurturing approach to students; ensuring opportunities are provided for them to reach their full potential.

#### Role in Society

5.38 The University recognises the role that Universities play in a fair and democratic society and success for the University of Sunderland is not measured solely by league tables but on the wider contribution that the institution makes to society.

#### Collaboration

- 5.39 Collaborating and partnering with schools, colleges, employers, students, other institutions in the UK and across the globe are important to the University's success.
- 5.40 The University's Strategic Plan covers the period 2016-2021 and sets out a vision and six bold ambitions to differentiate the University in the higher education sector. Over the next five years the University will deliver programmes that are distinctive and relevant with work integrated learning embedded within.
- 5.41 Research and practice will be recognised as contemporary with immediate impact for communities, business partners and students. Graduates will be known for being lifelong partners in the institution, able to access career accelerators and updated learning and practice throughout their lifetime.
- 5.42 A Masterplan is currently being developed to help inform the future development of the University estate and support strategic decisions concerning the investment and divestment of existing assets.

# Healthcare

#### **Current provision**

- 5.43 Providers of 'primary care' are the first point of contact for physical and mental health and wellbeing concerns, in non-urgent cases. These include general practitioners (GPs), dentists, opticians, and pharmacists. There are over 36,000 GPs in England, working in over 8,300 practices. For urgent cases, patients can visit a provider of urgent care, such as an accident and emergency department.
- 5.44 The NHS is funded by taxation with a fixed budget available to spend on services for the whole population. The planning and purchasing of NHS services is undertaken by

organisations known as commissioners. They are responsible for assessing the reasonable needs of their populations and using their buying power as purchasers to secure services that are affordable and of the highest quality.

- 5.45 All GP practices are required to be a member of a Clinical Commissioning Group (CCG). CCGs were created following the Health and Social Care Act in 2012 and replaced much of the role performed by Primary Care Trusts (PCT) in April 2013, although some of the staff and responsibilities have moved to Local Authority Public Health teams.
  - CCGs provide the organisational infrastructure to enable GPs, working with other health professionals, to commission services for their local communities.
  - The local authority is responsible for improving the public health of the people in their area.
- 5.46 The main priorities for public health improvement include stopping smoking, reducing alcohol consumption, eating more fruit and vegetables, and increasing physical activity levels.
- 5.47 NHS Sunderland Clinical Commissioning Group plans and buys local NHS care and services to meet the needs of the local community, for example mental health services, urgent and emergency care, elective hospital services, and community care.
- 5.48 The Sunderland Clinical Commissioning Group is responsible for a population of approximately 283,994<sup>22</sup> and 40 GP practices<sup>23</sup> (Figure 5.4). These GP practices cover those located in either NHS owned or private buildings. These practices are organised into five groups, split by the areas of: Coalfield, Sunderland East, Sunderland North, Sunderland West, and Washington.

| Ref | Name of Health Centre (HC)<br>or GP Practice | GP Practices<br>in building | Patient list size | NHSPS Building<br>or Private<br>Building |
|-----|--|-----------------------------|-------------------|--|
| 1   | Houghton HC                                  | 1                           | 7895              | NHSPS Building                           |
| 2   | Riverview HC                                 | 1                           | 5978              | NHSPS Building                           |
| 3   | Ryhope HC                                    | 1                           | 8128              | NHSPS Building                           |
| 4   | Southwick HC                                 | 3                           | 15880             | NHSPS Building                           |
| 5   | Monkwearmouth HC                             | 1                           | 4712              | NHSPS Building                           |
| 6   | Pallion HC                                   | 3                           | 22818             | NHSPS Building                           |

<sup>&</sup>lt;sup>22</sup> Sunderland NHS CCG, as at 1 July 2018. This number includes the number of patients registered with a GP Practice and does not include patients who have not registered or those that should have deregistered as they have moved away from Sunderland. For this reason, a direct comparison with Sunderland's population cannot be made.
<sup>23</sup> Latest data provided by the Sunderland NHS CCG at 1 July 2018.

| Ref | Name of Health Centre (HC)<br>or GP Practice                      | GP Practices<br>in building | Patient list size                           | NHSPS Building<br>or Private<br>Building |
|-----|---|-----------------------------|---|--|
| 7   | Silksworth HC   | 2                           | 14770                                       | NHSPS Building                           |
| 8   | Springwell HC   | 2                           | 12,118                                      | NHSPS Building                           |
| 10  | Victoria Road HC  | 3                           | 25,477                                      | NHSPS Building                           |
| 11  | Galleries HC  | 2                           | 23,374                                      | NHSPS Building                           |
| 12  | Park Lane   | 1                           | 4,133                                       | NHSPS Building                           |
| 13  | Hetton Group Practice   | 1                           | 11,252                                      | Private Building                         |
| 14  | Herrington Medical Centre   | 1                           | 8,172                                       | Private Building                         |
| 15  | Kepier Medical Practice   | 1                           | 8,483                                       | Private Building                         |
| 16  | Grangewood Surgery  | 1                           | 7,159                                       | Private Building                         |
| 17  | Westbourne Medical Group  | 1                           | 6,352                                       | Private Building                         |
| 18  | Deerness Park and Bunny Hill<br>(practice split across two sites) | 1                           | 13,891 (even<br>split across both<br>sites) | Private Building                         |
| 19  | Villette Surgery  | 1                           | 5,735                                       | Private Building                         |
| 20  | New City Medical Group  | 1                           | 5,204                                       | Private Building                         |
| 21  | Ashburn Medical Group   | 1                           | 4,877                                       | Private Building                         |
| 22  | Red House Medical Centre  | 1                           | 5,001                                       | Private Building                         |
| 23  | Fulwell Medical Centre  | 1                           | 9,444                                       | Private Building                         |
| 24  | St Bede Medical Centre  | 1                           | 8,353                                       | Private Building                         |
| 25  | Castletown Medical Centre   | 1                           | 2,152                                       | Private Building                         |
| 26  | Millfield Medical Group   | 1                           | 13,299                                      | Private Building                         |
| 27  | The Forge Surgery   | 1                           | 9,979                                       | Private Building                         |
| 28  | Happy House Surgery   | 1                           | 6,240                                       | Private Building                         |
| 29  | South Hylton Surgery  | 1                           | 4,061                                       | Private Building                         |
| 30  | Chester Surgery   | 1                           | 2,615                                       | Private Building                         |
| 31  | Rickleton Medical Surgery   | 1                           | 2,299                                       | Private Building                         |
| 32  | Harraton Surgery  | 1                           | 4,139                                       | Private Building                         |

| Ref | Name of Health Centre (HC)<br>or GP Practice | GP Practices<br>in building | Patient list size | NHSPS Building<br>or Private<br>Building |
|-----|--|-----------------------------|-------------------|--|
|     | Totals                                       | 40                          | 283,994           |  |

Figure 5.4: Total Number of GP Practices in Sunderland and Patient List Population Size (Source: CCG, 2018)

- 5.49 Primary care centres provide a variety of medical services through referral by health care professionals such as X-rays, ultrasounds, dietetics, dermatology, and family planning; urgent care centres allow people to walk in for urgent treatment when they cannot wait for the next GP appointment but where they do not need emergency treatment at Accident and Emergency department.
- 5.50 The following locations provide urgent care and primary care:
  - Bunny Hill Primary Care Centre, Downhill, Sunderland, SR5 4BW;
  - Pallion Health Centre, Hylton Road, Sunderland, SR4 7XF; and
  - Grindon Lane Primary Care Centre, Sunderland SR3 4DE (no urgent care centre at this site).
- 5.51 Washington and Houghton Primary Care Centres ceased urgent care services in 2019 and provision moved to an extended a scheme called Sunderland Extended Access Scheme which provides increased appointments for urgent care and minor injury services through local GP practices.
- 5.52 South Tyneside NHS Foundation Trust provides a range of community healthcare services across Sunderland, South Tyneside and Gateshead. In Sunderland it provides a hospice:
  - St Benedict's Hospice & Centre for Specialist Palliative Care, St Benedict's Way, Sunderland, Sunderland SR2 0NY.

5.53 City Hospitals Sunderland NHS Foundation Trust operate the following facilities:

- Sunderland Royal Hospital on Kayll Road;
- The Eye Infirmary on Queen Alexandra Road;
- The Monkwearmouth Hospital on Newcastle Road; and
- The Galleries Health Centre which is adjacent to the Galleries Shopping Centre.

#### Planned provision and funding

- 5.54 Sunderland CCG is struggling to attract sufficient GPs to support the health needs of the existing population. It is suspected that a combination of factors is hindering recruitment and retention within the area:
  - GPs are more likely to settle in areas close to where they train to become medical professionals, however the University of Sunderland does not offer a medical

degree, and it therefore struggles to attract newly qualified professionals to the area, this balanced with older GPs retiring means that there is a higher outflow than inflow of GPs; and

- The range of houses available in Sunderland is not sufficiently varied to provide larger style dwellings that are attractive to professionals.
- 5.55 An increase and change in the composition of Sunderland's population over the Plan period could place additional pressure on health care facilities in the City, thus requiring improvements to existing facilities or new purpose-built premises. This coupled with the GP shortage and reducing GP practice numbers will place pressure on health services in Sunderland. Whilst the issues of GP retention and GP practice provision is dealt with by the CCG directly, the planning system can assist to address planning issues to attempt to rebalance health provision in Sunderland.
- 5.56 The level and types of housing growth planned within the CSDP and draft A&D Plan will help to combat the perceived issues with retention of Health Care Professionals within the area, and thus help to deliver positive provision of this type of social infrastructure for the people of Sunderland. Additionally, the Planning Obligations SPD makes provision for health infrastructure requirements where evidence is provided of need.
- 5.57 The Council will continue to work with Sunderland NHS CCG to deliver better health services in Sunderland through the planning system, where appropriate and identify specific healthcare infrastructures within the infrastructure schedule, should they be needed to support the level of development proposed in the Local Plan

# **Emergency Services**

### Police

- 5.58 Northumbria Police serves a population of 1.5 million people from the Scottish border down to County Durham, and from the Pennines across to the North East coast. Northumbria Police force is split into three geographical area commands. The Southern Area Command of the Northumbria Police service covers the local authority areas of Sunderland City Council and South Tyneside Council.
- 5.59 During 2016 some police premises relocated within Sunderland, resulting in a variety of stations providing different types of services at the following locations:
  - The Central Police Office Unit is located in the City centre on Waterloo Place and provides a 24-hour reception where members of the public can call in to report a crime or ask an officer for crime prevention advice.
  - Southwick station is on Church Bank and is a traditional type of police station with a custody suite and 24-hour reception.

- Washington station is located at The Galleries and is open 24 hours-a-day to members of the public.
- Houghton le Spring is located on Dairy Lane, and is open Monday-Friday 9am 5pm

In addition, there are three bases for Neighbourhood Patrol Officers: Railway Row and Farringdon are co-located with the Fire service, and "The Old Orphanage" on Moor Terrace in Hendon.

- 5.60 There are no identified requirements for additional police stations in the City over the Plan period. The level and types of housing and economic growth planned within the CSDP and draft A&D Plans should not have any impacts on the level of policing required across Sunderland as the correlation between population size and crime rate is unproven. The existing facilities and strategies in place will ensure that policing issues are dealt with appropriately in the City over the Plan period.
- 5.61 The Northumbria Police Authority have a number of Crime Prevention Design Advisors who implement a national scheme called 'Secure by Design', the purpose of which is to enhance security, give greater reassurance and a reductions in crime, creating a safe and sustainable community and reduce demands on police resources. Design and Access Statements required for many planning applications should demonstrate how crime prevention measures have been considered in the design of the proposal.

### Fire and Rescue

- 5.62 Sunderland is served by the Tyne and Wear Fire and Rescue Service (TWFRS), as is Newcastle, North Tyneside, South Tyneside and Gateshead. Like most of the public sector, TWFRS is subject to extensive budget cuts across the country, as part of the on-going Government Spending Review. This requires careful planning and innovative solutions, to manage resources effectively without compromising the delivery of our services.
- 5.63 An Integrated Risk Management Plan (IRMP) is required for each Fire and Rescue Service nationally. The previous plan for the Tyne and Wear Fire and Rescue Service (TFRS) covered 2017-2020. A new plan is required to continue to make further efficiency and financial savings. More information on Fire and Rescue services provided within Sunderland is set down in the most recent District Plan, <u>Sunderland</u> <u>District Plan 2018-2019</u>.
- 5.64 The following Fire Stations are located in Sunderland:
  - Farringdon Community Fire Station, North Moor Road;
  - Marley Park Community Fire Station, Old Mill Road;
  - Rainton Bridge Community Fire Station, Mercantile Road, Rainton Bridge;
  - Sunderland Central Community Fire Station, Railway Row; and

- Washington Community Fire Station, Glover Industrial Estate.
- 5.65 The Service Delivery Headquarters, which is an office only, is located on Nissan Way in Washington.
- 5.66 The fire service is now sharing some of its locations with other services. Farringdon and Sunderland Central Community Fire Stations share facilities with the neighbourhood police teams.
- 5.67 At the Sunderland Central Station, the National Community Rehabilitation Service shares the car park with the fire service. As a consequence, three different organisations are using a joined-up approach for the benefit of the community: people on community service will attend clean-up jobs and put rubbish and fly-tipping into bags at an agreed location, and the Local Authority will then collect this rubbish. As a result, it is hoped that this will reduce the incidences of fires lit through anti-social behaviour.
- 5.68 The level and types of housing and economic growth planned with the CSDP and draft A&D Plan should not have any impacts on the level of fire and rescue services required across Sunderland, primarily because new buildings must meet current building regulations which require sprinklers in commercial buildings and hard-wired smoke alarms in new-build dwellings. These measures have reduced incidents and much of the fire service's work is now preventative. The existing facilities and strategies in place will ensure that incidents are dealt with appropriately in the City over the Plan period.

### Ambulance

- 5.69 Ambulances are run by ambulance trusts throughout England, roughly based on counties. Each ambulance trust typically has 10-15 stations, which vary in size. Across the whole of the North East, the Ambulance Service deals with around 1,050-1,100 Accident and Emergency patients a day.
- 5.70 The North East Ambulance Service NHS Foundation Trust (NEAS) operates across Northumberland, Tyne and Wear, County Durham, Darlington and Teesside. It provides an Emergency Care Service to respond to 999 calls, and a Patient Transport Service (PTS) which provides pre-planned non-emergency transport for patients in the region. NEAS also delivers specialist response services through the Hazardous Area Response Team (HART). HART units are made up of specially-trained paramedics who deal with major incidents.
- 5.71 The majority of the Trust's services are commissioned and paid for by 10 local CCGs, meaning that they are accountable to them for performance and the delivery of safe, effective and responsive care. The Trust forms an integral part of the health service across the North East and works closely with many NHS partners to ensure services for patients are joined-up and as effective as possible. Local partners include eight acute hospital trusts, two mental health trusts, 12 local unitary authorities, police and fire services and voluntary agencies.

5.72 There are four ambulance stations within Sunderland, based at:

- Pallion
- Ryhope
- Rainton Bridge
- Peel Centre, Washington
- 5.73 To help reduce over-reliance on Ambulances and A&E, people can phone the NHS 111 non-emergency number, for situations where they think they urgently need medical help, but it is not a life-threatening situation. The NHS 111 service will ask questions to assess symptoms, then provide healthcare advice or direction to the local service that can help best, such as A&E, an urgent care centre, or a late-opening chemist.
- 5.74 The level and types of housing and economic growth planned within the CSDP and A&D Plan should not have any impacts on the level of Ambulance Services required across Sunderland, primarily because transportation requirements are based on health care needs.

# **Cemeteries and Crematoria**

#### **Current provision**

5.75 The Council provides bereavement services via the 10 Cemeteries in the city; three in Sunderland South, three in North Sunderland, three in the Coalfields and one in Washington. There is a single Crematorium in Sunderland, and this is located at the Bishopwearmouth cemetery. The Council also provides grave digging services at three churchyards.

### **Planned provision and funding**

- 5.76 Although the Council has sufficient space for burials across the city as a whole for the next 40 years, there are specific areas of concern. The cemetery located in Washington Village has no new graves available for purchase. There are significant numbers of reserved graves where the Exclusive Right of Burial has been purchased by a resident for their future use. Whilst these graves are currently empty, burials can only be carried with the permission of the purchaser.
- 5.77 An extensive search for suitable land on which to site a new cemetery in the Washington area is on-going. A number of potential sites have been investigated but have been found unsuitable for use as burial ground. In the majority of cases this was due to the area's industrial and mining heritage.
- 5.78 Two areas of land have been reserved for future use as burial grounds. These are adjoining Sunderland (Grangetown) Cemetery (1.99ha) and Ryhope Cemetery (0.71ha). Based on the average graves sold per annum, this would extend the availability of burial for a further 20 years.

# **Indoor Sports Facilities**

### **Current provision**

- 5.79 The city's indoor sports facilities provide venues for a variety of sports including badminton, squash, health and fitness suites, indoor bowls, indoor tennis and studios for fitness Studio activities. There is a mix of provision across the city including public and private facilities.
- 5.80 The council has a long history of investing in its leisure facilities and an understanding of the positive impact that sport and physical activity can have on the local population. It remains committed to improving the health and wellbeing of its residents. It underpins this commitment in its Corporate and Local Plans, alongside recognition of the importance of working in partnership with other agencies to deliver opportunity across the City.
- 5.81 In February 2020 an assessment of indoor leisure facilities was undertaken to review the city's indoor leisure needs and explore opportunities for improved provision against the context of future population and housing growth<sup>24</sup>. The assessment explored provision of swimming pools, sports halls, health & fitness studios, squash facilities, indoor bowls facilities, indoor tennis and velodrome provision.
- 5.82 Indoor multi-purpose sports halls are one of the main facilities for community sport as they provide venues for a range of sport and recreational activities. There are 37 sports halls within Sunderland, and 100% of the resident population are within 20 minute drive of sports hall facilities. Sports hall provision across Sunderland has improved considerably over the past few years. Opening of the 12-court hall at the Beacon of Light has seen netball move back into the city with it appearing to flourish. Futsal, basketball and netball are all popular in the City, alongside the more traditional sports of badminton and volleyball. Community available sports halls are generally of a higher than average quality and are fit for purpose. The Beacon of Light and Washington Leisure Centre are full to capacity, but Raich Carter Sports Centre and many of the facilities at schools and academies are not. Some do not open to the community at all while others are open for reduced hours or specifically during term time only.
- 5.83 Sunderland has an extensive and modern supply of public swimming pool sites of reasonable quality. There are 20 swimming pools across 16 sites in the wider Sunderland area, including the Sunderland Aquatics Centre. The whole Sunderland population resides within 20 minutes' drive time of a swimming pool, with over half (53.4%) of the population living within a one mile walk of a pool facility. The 2020 needs assessment identifies a need to maintain and improve the quality of Farringdon

<sup>&</sup>lt;sup>24</sup> Sunderland City Council: Assessing needs and opportunities for indoor leisure facilities (February 2020).

Community Academy and the below average swimming pools in the area. (Monkwearmouth Academy, Southmoor Academy and Thornhill School).

- 5.84 The market for health and fitness is growing nationally with different market segments utilising different types of facility. Health and fitness facilities are normally defined and assessed using a base of a minimum of 20 stations; a station is a piece of static fitness equipment. Most health and fitness suites require a monthly membership fee, which does not allow for public or community access. There are 25 health and fitness suites in Sunderland which offer 20 stations or more with an additional 43 dance studios identified.
- 5.85 There is also provision for cycling at Hetton Lyons Country Park, two indoor tennis centres with 16 courts and one indoor bowls facility at Houghton Sports Centre, with a total of six rinks.

### **Planned provision and funding**

- 5.86 The needs assessment provides a series of strategic recommendations that are being used to help improve the health of residents of Sunderland and is used for sport facility planning and to support applications for external funding.
- 5.87 The report highlights that significant investment has been made in the general stock of sports halls although several, such as St Aidens High School, still require investment and refurbishment in order for them to appeal to a more discerning leisure market. In addition, there is a need to maintain and improve the quality of Farringdon Community Academy pool and the below average swimming pools of Monkwearmouth Academy, Southmoor Academy and Thornhill School
- 5.88 However, the assessment indicates that population growth in Sunderland is projected to be fairly modest over the timespan of the Local Plan. Consequently, it is unlikely that demand for additional facilities will outstrip current supply. The Council does not currently have any plans for any capital bids to provide new or additional leisure facilities in Sunderland and has not identified indoor sports facility projects within the infrastructure schedule, at this point in time. This IDP will be updated accordingly, should this position change.

### **Community Centres**

5.89 There are 27 Community Centres across the City; 25 of these are owned by the Council and are leased to voluntary management committees who manage the buildings and the delivery of services and activities from there, for the remaining two buildings, the Council is the holding trustee and does not own the premises. In addition, the Council has 41 other buildings which are leased out to the voluntary and community sector (VCS).

- 5.90 Council buildings transferred to the VCS are used in a variety of ways including office space for the organisation, and service delivery from which includes:
  - Community Associations (for a wide range of activities);
  - Sports Clubs; and
  - Health Projects.

5.91 There are no plans to close any facilities or build new facilities.

# Libraries

### **Current provision**

- 5.92 The provision of public libraries in England is a statutory service that must be provided by Councils (see the Public Libraries and Museums Act 1964).
- 5.93 Following a review and two-stage public consultation process in 2017, the current public Libraries Services delivery model consists of a city centre library, located within Sunderland Museum and Winter Gardens, a Local Studies provided at the Elephant Tea Rooms and public access ICT is available from Fawcett Street, town centre libraries in Houghton-le-Spring and Washington, a Books at Home service, integrated working with the library services at Sunderland University and expanded digital offer and community delivery through community organisations. Alongside public library provision a traded Schools Library Service offers support and resources to the city's schools. At present 81 schools buy into this service.
- 5.94 A critical part of developing the service has been the incorporation of sustainable modern technological and e-based services. Customers can manage their accounts online through the council's website and a dedicated library app, download from e-book, e-audio book and magazine collections, children's apps and access refreshed and updated ICT provision including free wi-fi, from library buildings. A planned upgrade of the Library Management System will further enhance customer management of accounts and improved access 24/7.

5.95 Current locations are:

- City Library @ Sunderland Museum and Winter Gardens, Burdon Road Sunderland SR1 1PPLocal Studies Library), 1<sup>st</sup> Floor, Fawcett Street, Sunderland SR1 1RE
- Library free computer and internet access Ground Floor, Customer Service Network, Fawcett Street, Sunderland, SR1 1RE
- Houghton Library and Customer Service Centre, 74 Newbottle Street, Houghtonle-Spring, DH4 4AF
- Washington Town Centre Library & Customer Service Centre, Independence Square, Washington, NE38 7RZ
- Schools Library Service, Sandhill Centre, Grindon Lane, Sunderland SR3 4EN

5.96 Community led library provision is available at:

- Fulwell Community-led Library, Dene Lane, Fulwell, SR6 8EH
- Hetton Hub Community-led Library, Welfare Road, Hetton, DH5 9NE
- Kayll Road Community-led Library, Sunderland, SR4 7TW
- Shiney Row Community-led Library, ShARP, 17 Beatrice Terrace, Shiney Row, Houghton le Spring DH5 4QW
- Thorney Close Action and Enterprise Centre Community-led Library, c/o SNCBC 120 Thorndale Road, Sunderland SR3 4JQ
- Washington Millennium Centre Community- led Library, The Oval, Concord, Washington, NE37 2QD

### Planned provision and funding

- 5.97 Following the review of library services in 2016-2017 funding for library services is now sustainable and is likely to continue at current levels. The Council is now actively exploring the feasibility of alternative governance models for the service, using the Libraries Alternative Delivery Models Tool Kit provided by Department for Digital, Culture, Media and Sport (DCMS).
- 5.98 Additional funding streams are being actively explored. A recent development is the inclusion of the Society of Chief Librarians (SCL) on the Government's supplier framework for assisted digital and digital inclusion. The aim is that nationally co-ordinated bids by SCL will provide local authority library services with access to funding for range of digital support activities
- 5.99 At a national level the Libraries Taskforce has published a five year ambition for public libraries in England (2016-2021)<sup>25</sup>. The document seeks to provide leadership and help to reinvigorate the public library sector in England through:
  - Encouraging common design principles

25

- Planning public library services to meet local needs
- Consider different models for local service delivery
- Fund library services in varied and sustainable ways
- Define what an excellent library service looks like
- Help libraries use better evidence to support decision making
- Promote stronger coordination and partnership working
- Develop the library workforce, now and for the future

https://assets.publishing.service.gov.uk/government/uploads/system/uploads/attachment\_data/file/579207/Libraries s\_Deliver - Ambition for Public Libraries in England 2016 to 2021 accessible version .pdf

- Refresh the image of libraries and raise awareness of the wide range of services libraries provide
- 5.100 The Council does not have plans to provide any new library facilities across the city at present. Therefore, no infrastructure has been identified within the infrastructure schedule as part of this update.

# **Cultural Facilities**

### **Current provision**

- 5.101 Culture is generally understood<sup>26</sup> to include the following areas: art (including visual arts, literature, music, theatre and dance), architecture, crafts, creative industries, design, heritage, historic environment, museums and galleries, libraries, archives, film, broadcasting and media. Cultural facilities therefore provide venues for members of the public and the community to congregate, providing a valuable form of social infrastructure, ensuring that a location is valued, and the wider area is seen as a desirable place to live and work.
- 5.102 The Sunderland Cultural Partnership was established in 2013, and is a collaboration led by University of Sunderland, Sunderland City Council and Music, Arts and Culture (MAC) Trust, with support from Arts Council England. The partnership brings together many of Sunderland's cultural organisations including Faculty of Arts, Design and Media, National Glass Centre, Cultural Spring, Northern Gallery for Contemporary Art, Sunderland Museum and Winter Gardens, Arts Centre Washington, Sunderland Empire, North East Photography Network, Libraries Service and Canny Space.
- 5.103 The aim of the partnership is to coordinate cultural vision, promote joint planning and facilitate better engagement between partners across the city. Over the past year Sunderland Cultural Partnership has been working with key individuals and organisations to forge a new vision for arts and culture in the city.
- 5.104 Good cultural provision can attract residents and business to an area, bring together new and existing communities, and help deprived communities to raise their aspirations and reach their potential. Having worked with partners from across the city to create the Sunderland Cultural Strategy (2014), work is now underway to implement the city's ambition to fulfil its true potential as a thriving vibrant place to live, work and visit. The city is continuously aiming to ensure that it continues to raise the cultural offer.
- 5.105 Sunderland has a range of facilities including theatres, a number of Museums and Galleries and a range of nationally recognised sites including the National Glass

<sup>&</sup>lt;sup>26</sup> Definition of Culture is taken from Department for Digital, Culture, Media and Sport in the UK City of Culture 2017 guidance

Centre, Washington Old Hall, Hylton Castle, Penshaw Monument and St Peters Church.

- 5.106 Sunderland has three theatres: Sunderland Empire which is managed through the Ambassador Theatre Group on behalf of the City Council, the Arts Centre Washington and The Royalty Theatre (a voluntarily-run organisation). Sunderland Empire had £4.5 million spent on its redevelopment in 2012 to enable it to stage West End shows. The Empire is now the only theatre between Manchester and Edinburgh large enough to accommodate West End touring productions and continues to attract large productions to the City and the region.
- 5.107 There are six Museums spread throughout the city:
  - The Fans Museum,
  - Sunderland Museum and Winter Gardens,
  - Washington F-Pit,
  - Bowes Railway Museum,
  - Fulwell Mill, and
  - North East Land Sea and Air Museum (NELSAM, a voluntary-led organisation).
- 5.108 The National Glass Centre's purpose is to support the production, education, presentation and enjoyment of contemporary glass. The site is currently managed through University of Sunderland and is supported through Sunderland City Council.
- 5.109 Washington Old Hall is situated in Washington and is the ancestral home of George Washington, it is managed through the National Trust.
- 5.110 Hylton Castle is a designated Scheduled Ancient Monument, in the guardianship of English Heritage. The castle is one of the oldest buildings in the City. This iconic historic building has been recently restored to accommodate learning spaces, café, exhibition and flexible community spaces, to act as heritage hub at the heart of the local community. The project has created a flagship heritage attraction for Sunderland with a strong emphasis on young people, offering training and apprenticeship programmes, opportunities in heritage asset management, interpretation, tourism, hospitality and governance. This will sit aside an inclusive and wide ranging programme of events and activities designed to appeal to a wide, multi-generational audience
- 5.111 St Peter's Church is one of the UK's earliest stone churches and parts of the original church are still standing, including the West Wall, porch and stone carvings. St Peter's was also once home to the Venerable Bede, one of our greatest ever scholars.
- 5.112 Bowes Railway Museum is identified on the Historic England Heritage 'At Risk' Register. The whole railway, including the buildings, machinery and rolling stock is now a Scheduled Ancient Monument and is managed by the Bowes Railway Company Ltd

on behalf of the current owners. Sunderland City Council is working with a community organisation to address the issues of the under-utilised site and move forward to ensure the site becomes viable for the long-term future.

- 5.113 Fulwell Windmill was formerly on the Historic England Heritage 'At Risk' Register due to the current state of the Mill which had suffered severe damage due to inclement weather conditions. Work allowed for part of the site to be transferred to a local community organisation, who have redeveloped the visitor experience and expanded services in the area, as part of the Windmill's long-term development.
- 5.114 Holy Trinity/Canny Space Project, which was led by the Churches Conservation Trust, has brought the church back into community use and transformed it into a centre of stories that brings to life the unique history of the space and the City.
- 5.115 Sunderland Music Arts and Culture (MAC) Trust has redeveloped the Old Fire Station in High Street West and the surrounding area to bring it back to life as a hub for cultural activity. It hosts dance and drama studios, a heritage centre and a bar and restaurant

### **Planned provision and funding**

5.116 Future aspirations/projects for cultural provision in Sunderland include:

- Bowes Railway: working with Historic England, the current Board of Trustees and Sunderland North Community Business Centre, the site is now being developed through a recent Heritage Lottery Fund Grant, to develop the site as a viable and sustainable visitor attraction.
- Sunderland Music Arts and Culture (MAC) Trust supported by Sunderland City Council, Arts Council England and the National Lottery Heritage Fund are leading on the construction of an £11m Fire Station Auditorium to the rear of the recently redeveloped old fire station in High Street West. The auditorium will present a wide range of music, theatre, comedy and dance and will seat 460 and have capacity for 800 people standing, as well as an outdoor performance space. The auditorium is expected to open late 2021.
- The Culture House, a state-of-the-art library and community hub, is planned for the site of The Corner Flag on the south side of Keel Square as part of Riverside Sunderland. The Culture House will house libraries for adults, children and young people, as well as spaces for creativity and innovation. The building is set for completion by 2023. Traditional and digital resources will be

available alongside flexible community and meeting spaces, a coffee shop and roof terraces overlooking Keel Square.

5.117 With the nature of cultural provision, there is a heavy reliance on working with a wide range of bodies and the private sector to secure funding and to deliver facilities. No

| Sources of information and additional reading  |
|--|
| Education  |
| Sunderland Council, 2020, Admission to Primary School Booklet 2021-22.<br>[ONLINE]   |
| https://www.sunderland.gov.uk/media/22585/Admission-to-primary-school-booklet-2021-<br>22/pdf/cs10280 Admission to Primary Full.pdf?m=637346520752500000   |
| Sunderland Council, 2020, Admission to Secondary School Booklet 2021-22.<br>[ONLINE]   |
| https://www.sunderland.gov.uk/media/22586/Admissions-to-Secondary-School-booklet-<br>2021-22/pdf/Secondary_booklet - final_version.pdf?m=637382644196900000  |
| Healthcare   |
| Sunderland Clinical Commissioning Group  |
| http://www.sunderlandccg.nhs.uk/   |
| South Tyneside NHS Foundation Trust  |
| https://www.stft.nhs.uk/   |
| Guide to the Healthcare System in England, NHS, May 2013 [ONLINE]  |
| https://www.gov.uk/government/uploads/system/uploads/attachment_data/file/194002/94<br>21-2900878-TSO-NHS_Guide_to_Healthcare_WEB.PDF  |
| Emergency Services   |
| Northumbria Police [ONLINE] https://www.northumbria.police.uk/   |
| Tyne and Wear Fire and Rescue Service [ONLINE] http://www.twfire.co.uk/  |
| North East Ambulance Service [ONLINE] <u>https://www.neas.nhs.uk/</u>  |
| Sunderland Volunteer Life Brigade [ONLINE] https://www.sunderlandvlb.com/  |
| Indoor Sports Facilities   |
| Sunderland City Council, March 2020, Assessing Needs and Opportunities for<br>Indoor Leisure Facilities. [ONLINE]<br>https://www.sunderland.gov.uk/article/12801/Allocations-and-Designations-Plan |
| Cultural Facilities  |

Sunderland Cultural Partnership, October 2014, *Sunderland Cultural Strategy* [ONLINE] <u>http://sunderlandculturalpartnership.co.uk/scp/wp-</u> content/uploads/2014/10/Strategy-Document.pdf accessed 13 October 2016

Department for Culture, January 2013, *Media and Sport in the UK City of Culture 2017 Guidance* [ONLINE]

https://www.gov.uk/government/uploads/system/uploads/attachment\_data/file/89369/UK City\_of\_Culture\_2017\_Guidance\_and\_Criteria.pdf

# **6 Environmental Infrastructure**

# **Green Infrastructure**

### **Current provision**

- 6.1 Green infrastructure embraces a network of multi-functional green spaces in urban areas, the countryside in and around towns and the wider countryside. It encompasses the full range of natural and historic landscape, including woodlands, street trees, allotments, parks and gardens, and 'blue infrastructure' in the form of rivers, ponds and wetlands. It brings many social, economic and environmental benefits, attracting investment, jobs and people.
- 6.2 Sunderland City Council prepared a Green Infrastructure Strategy in 2018. This identifies GI corridors throughout the city and beyond and also identifies priority areas for GI delivery. The GI Strategy has informed a Delivery and Action Plan which details projects and priorities for action to promote and take the strategy forwards to delivery.

### Greenspace

- 6.3 A Greenspace Audit and report was originally published in 2012 by the City Council and was further reviewed and updated in December 2018 to inform the CSDP and again in December 2020 to inform the Draft A&D Plan and to identify greenspace sites for protection. The 2020 Greenspace Audit has identified a total of 1,749 greenspace sites within Sunderland, totalling 3,878.46 hectares, or 27.7% of the city area. Combined with the open countryside in Sunderland, there are nearly 8,000 hectares (55%) of 'undeveloped' green land in the city. This audit also analysed the quantity, quality, local value and site accessibility of greenspaces.
  - Quantity the amount (by type) of greenspace available.
  - Quality based on detailed survey results, and existing known data.
  - Value capturing how important greenspace is to people.
  - Accessibility how accessible each type of greenspace is available across the city, and also identifying known key physical barriers to access such as rivers, major roads and railways.
- 6.4 Greenspaces often have multiple functions, and it is very difficult to accurately split the land-take by the different types of greenspace identified. As an example, Mowbray Park is primarily classed as formal parkland, but also provides an element of amenity greenspace, natural greenspace, outdoor play, outdoor sport and civic space. As a general guide, the split by greenspace type can be broadly shown by identifying the primary use. This is shown in Figure 6.1 below.

#### Sunderland City Council | Infrastructure Delivery Plan December 2020

| Primary Use                         | Number of Sites  | Hectares | % of overall |
|-------------------------------------|------------------|----------|--------------|
|                                     |                  |          | greenspace   |
| Allotments and community gardens    | 99               | 99.54    | 2.56         |
| Amenity greenspace                  | 1137             | 753.74   | 19.43        |
| Cemeteries and church grounds       | 43               | 108.83   | 2.81         |
| Civic spaces                        | 30               | 14.79    | 0.38         |
| Natural and semi natural greenspace | 220              | 1536.43  | 39.61        |
| Outdoor sports facilities           | 61               | 500.96   | 12.92        |
| Parks and formal gardens            | 45 <sup>27</sup> | 605.23   | 15.61        |
| School playing fields and grounds   | 115              | 259.19   | 6.68         |
| Total                               | 1749             | 3878.46  | 100          |

Figure 6.1: Greenspace Provision by Primary Use

- 6.5 The Green Flag award is the benchmark national standard for parks and green spaces in the UK. Applications to receive the award are assessed against eight criteria. The following six Parks currently have the Green Flag award in Sunderland:
  - Roker Park,
  - Mowbray Park,
  - Herrington Country Park,
  - Hetton Lyons Country Park,
  - Elba Park and
  - Barnes Park.
- 6.6 The following key messages are set out within the report:
  - Sunderland is a green city. The amount of greenspace appears to be above the national average, and when combined with the amount of open countryside also in the city, it is accurate to report that 55% of the overall city area is green field (undeveloped);
  - The establishment of country parks in recent years has significantly boosted the amount of overall parkland in Sunderland, and this appears to be a positive proportion when compared nationally;
  - Access to natural greenspaces and woodland in Sunderland is much better than national organisations envisage;
  - We have 50% more allotments than the England average recommendation;
  - There is no clear distinction regarding the amount of greenspace provision in urban and suburban areas, in contrast to national trends.
  - Unlike national indicators, in Sunderland the provision of recreation grounds and sports facility provision does not vary greatly between urban and peripheral areas.

<sup>&</sup>lt;sup>27</sup> there are 42 parks identified, some are split across different Wards

- Again, unlike the national picture, there is no clear-cut trend in Sunderland indicating that poorer areas have lower greenspace provision. Areas of former heavy industry are probably better indicators of higher greenspace provision.
- Closely mirroring national trends, the quality of Sunderland's greenspace is more in deprived areas
- 6.7 The Greenspace Audit provides a series of policy recommendations and identifies where potential projects could be developed to address spatial deficiencies and inequalities. Primarily, these solutions are located on existing greenspaces that are identified to be protected through the draft A&D Plan.

# Biodiversity

### European Network of Designated Sites

- 6.8 The Natura 2000 sites within Sunderland are as follows:
  - Durham Coast Special Area of Conservation (SAC);
  - Northumbria Coast Special Protection Area (SPA); and
  - Northumbria Coast Ramsar Site.

The SAC overlaps part of the SPA and Ramsar site, while the SPA is also a designated Site of Special Scientific Interest (SSSI). Both areas are fragmented, comprising discrete portions of the coast north and south of the Wear Estuary. The primary interest features are:

- Durham Coast SAC Vegetated sea cliffs of the Atlantic and Baltic Coasts
- Northumbria Coast SPA Breeding little tern (Sterna albifrons), wintering turnstone (Arenaria interpres) and wintering purple sandpiper (Calidris maritima)

### Nationally and Locally Designated Sites

- 6.9 There are 17 nationally-designated Sites of Special Scientific Interest (SSSI) in Sunderland that are protected from development due to their special wildlife or geological value.
- 6.10 There are five Local Nature Reserves (LNR) in Sunderland that are places with wildlife or geological features that are of special interest locally:
  - Barmston Pond Local Nature Reserve
  - Fulwell Quarry Local Nature Reserve
  - Hetton Bogs Local Nature Reserve
  - Hylton Dene Local Nature Reserve
  - Tunstall Hills Local Nature Reserve

6.11 In addition the City contains:

- 63 Local Wildlife Sites, plus an additional 18 new proposed sites, identified for designation in the Local Wildlife Sites Review (LWS);
- 6 Local Geological Sites (LGS);

### Local Wildlife Sites

- 6.12 The NPPF requires Local Plans to identify, map and safeguard components of local wildlife-rich habitats and wider ecological networks. The NPPF considers Local Wildlife Sites to be a component of the ecological network.
- 6.13 As part of the preparation of the draft A&D Plan, the Council has undertaken a comprehensive review of the 63 designated Local Wildlife Sites in Sunderland. The Local Wildlife Sites Review<sup>28</sup> undertook site surveys of all sites using the Local Wildlife Sites Administration and Selection Criteria.
- 6.14 The Local Wildlife Sites Review recommended minor boundary amendments to 22 sites to address small discrepancies due to anomalies such as original mapping errors. The Review also recommended major boundary amendments to 28 sites and the identification of 18 new sites for designation.
- 6.15 The proposed boundary amendments and new sites received endorsement from the Local Wildlife Sites Partnership and are identified in the draft A&D Plan and the Policies Map<sup>29</sup>

### Local Biodiversity Action Plan

- 6.16 The Local Biodiversity Action Plan (LBAP) identifies targets and actions for priority habitats and species in Sunderland and wider North East sub-region and delivers actions through partnership working. The aims of the LBAP are to conserve and enhance the biological diversity of the area and contribute to conserving and enhancing both national and international biodiversity.
- 6.17 Habitats of nature conservation importance in the Local Biodiversity Action Plan (LBAP) include:
  - Magnesian Limestone Grassland;
  - early successional brownfield;
  - Ancient Semi-Natural Woodland;
  - ponds, rivers and streams;
  - lowland fen and meadows
  - hedgerows, veteran trees;

<sup>&</sup>lt;sup>28</sup> Sunderland City Council Local Wildlife Review (2020) https://www.sunderland.gov.uk/article/12801/Allocationsand-Designations-Plan

<sup>&</sup>lt;sup>29</sup> See https://www.sunderland.gov.uk/article/12801/Allocations-and-Designations-Plan

- coastal habitats;
- built structures; and
- waxcap grassland.
- 6.18 Land and built structures that support species and habitats of conservation concern, including designated sites, are under a mix of private and Council ownership and management. Sites include urban fringe pasture and woodland, wetland and riparian habitats, saltmarsh, coastal beaches and cliffs, public parks and greenspace, transport corridors, quarries and brownfield land.

Designated wildlife and geological sites are integral to a wider network of local and strategic Wildlife Corridors that underpins and informs Green Infrastructure and broader infrastructure delivery.

#### **Planned Provision and Funding**

- 6.19 Management of designated wildlife sites varies depending on designation, ownership, land use and location. Natural England monitors the management of international sites and SSSIs, to ensure landowners (including the Council) maintain the favourable conservation status of sites and species. Local Nature Reserves, Local Geological Sites (LWS and LGS) and other important greenspaces are managed by the Council or private landowners and managers with the support of the Council.
- 6.20 Developers will be expected to deliver public realm and green infrastructure within new developments, and to make contributions towards the creation of green infrastructure corridors.
- 6.21 The IDS for the SSGA has identified that measures will be required to address the Habitat Regulations and that Suitable Alternative Natural Greenspace (SANG) will need to be implemented by the developer at a level of 18ha per 1,000 dwellings; contributions will be sought towards the on-going maintenance of these SANGs.
- 6.22 The IDS for the SSGA has identified that allotment provision will be requested at 15 plots per 1,000 households, and therefore 42 plots will be required as a consequence of development within the SSGA.
- 6.23 A variety of biodiversity enhancements are identified to help ensure that the SSGA is acceptable in planning terms, these vary on a site-by-site basis across the area and should be funded by the developer; more details are included within the schedule at the end of this document.
- 6.24 Similar to the SSGA, the strategic sites of Washington Meadows and Riverside Sunderland will also require green infrastructure and biodiversity enhancements and improvements. Subject to further feasibility work, these infrastructures will be detailed within their own respective IDPs and identified within future IDP schedule updates.

# **Sport and Recreation**

### **Current Provision**

6.25 The overall number of playing pitches in Sunderland which are available for community use (including rested pitches/ greens) is summarised below by type of ownership and by sport in Figure 6.2. For school or college pitches, only those which have community access are included.

|                 |       |                | Footb        | all      |          | Rugby Route |       |       |        |
|-----------------|-------|----------------|--------------|----------|----------|-------------|-------|-------|--------|
|                 | Adult | Youth<br>11v11 | Youth<br>9v9 | Mini 7v7 | Mini 5v5 | Cricket     | Union | Bowls | Tennis |
| City<br>Council | 62    | 2              | 8            | 0        | 0        | 4           | 5     | 16    | 24     |
| Other           | 22    | 13             | 15           | 21       | 7        | 7           | 7     | 7     | 71     |
| Total           | 84    | 15             | 23           | 21       | 7        | 11          | 12    | 23    | 95     |

Figure 6.2: Total Number of Pitches in Sunderland Available for Community Use (Source: Playing Pitch Plan, 2018)

- 6.26 A Playing Pitch Plan (PPP) has been prepared for Sunderland and was published in January 2018. The PPP considers the following playing pitches and outdoor pitch sports:
  - Football pitches
  - Cricket pitches
  - Rugby Union pitches
  - Artificial Grass Pitches (AGPs), including sand based/filled and 3G surfaces
  - Bowling greens
  - Tennis courts
- 6.27 The issues and shortfalls for pitches across Sunderland are summarised for each type of sport, considering their quality and whether they are subject to 'overplay' or spare capacity. The PPP also identifies 'lapsed sites' and provides more information on each including a position statement. (Lapsed sites are those sites where the last known use was as a playing field more than five years ago.)

### Planned Provision and Funding

### **Playing Pitch Plan**

6.28 The PPP provides a framework for the maintenance and improvement of existing outdoor sports pitches and ancillary facilities. It provides recommendations for each site, based on current levels of usage, quality and demand, as well as the potential of

each site for enhancement. Playing Pitch Plan recommendations have been developed with the aim of ensuring maximum benefit and access to pitches for city residents.

6.29 The Council have worked in partnership with the Football Association, Football Foundation and Sport England to deliver three football hubs across the city. The Sunderland 'Park Life Programme' aimed to increase the numbers participating in football by increasing the number of 3G artificial turf pitches, associated facilities and improvements to natural grass pitches. One of the hub sites includes a commercial health and fitness facility. The Sunderland Park Life programme was launched in autumn 2019 and has successfully delivered three hubs at Northern Area Playing Fields, Washington; Community North Sports Complex at Downhill, North Sunderland and Ford Quarry, South Sunderland .

### **Play and Urban Games Plan**

- 6.30 The Play and Urban Games Delivery Plan identifies where money has been received that can be allocated to new and improved play facility projects. The projects are not included in the infrastructure schedule as they do not constitute critical or essential requirements. Details of the individual projects can be obtained through examination of the annual delivery plan.
- 6.31 The Council will review and monitor the provision of sports facilities within the city in the light of changing demands, leisure trends and preferences. Where deficiencies and oversupply issues are identified, the Council will aim to work with partners to address this. In some cases, sports facilities and playing pitches will be protected from development, unless it can be demonstrated that they are surplus to requirements, through a robust assessment of need. Where there is identified need for particular sports facilities or playing pitches the loss of these facilities will not be permitted unless an equivalent or better quantity and quality replacement provision is provided.

# Flood Risk

### **Current Provision**

- 6.32 Flooding can occur from different sources and in many different ways. Different types and forms of flooding present a range of different risks and the flood hazards of speed of inundation, depth and duration of flooding can vary greatly. Sunderland is a coastal city, containing the mouth of the River Wear, therefore the management of flood risk from all sources is an important local issue.
- 6.33 Sunderland City Council is the Lead Local Flood Authority (LLFA) and has overall responsibility for the management of surface water within the administrative boundary of Sunderland. In its role as LLFA, the Council has produced a Local Flood Risk Management Strategy (LFRMS) which sets out the roles and responsibilities, duties

and powers the council has to manage flood risk from localised sources across Sunderland and its duty to develop, maintain, apply and monitor a strategy for local flood risk management that encompasses all sources of flooding.

- 6.34 An initial Level 1 Strategic Flood Risk Assessment (SFRA) was produced in 2018 to inform the CSDP and as part of the draft A&D Plan's preparation, a subsequent Level 1 SFRA (2020) update has been undertaken. The SFRA considers city-wide flood risks and general management of flood risk. Flood zones 2 and 3 are constrained largely to the narrow margins along the River Wear and other smaller watercourses e.g. the River Don. The only areas of any extent recognised as potential flood risk are located in low lying areas including Sunderland Docks, South Hylton, Penshaw and Fatfield, Sedgeletch and Rainton Bridge.
- 6.35 The main fluvial risk comes from the River Wear towards the west, affecting Fatfield; the River Don and Usworth Burn; and Moors Burn affecting towns such as Hetton-le-Hole and Houghton-le-Spring. The main tidal risk comes from the River Wear with surface water risk spread across the entire authority area with areas in the south being of particular risk around Hetton-le-Hole and Houghton-le-Spring. The areas with the highest levels of groundwater vulnerability are located in the south around areas such as Hetton-le-Hole and Houghton-le-Spring and in the area around Fatfield, Farringdon, Ashbrooke and Thorney Close, and along the northern boundary where the River Don runs. A high proportion of the authority area is categorised as very little or no risk of flooding from groundwater. The only area at reservoir risk is where the River Wear enters into the authority area, at Fatfield.

Critical Drainage Areas have been identified in Sunderland within the drainage areas of Barnes Burn, Hendon Burn, Houghton/Hetton, Herrington, Seaburn/Roker and central Washington.

### **Planned Provision and Funding**

- 6.36 The risk of flooding does however change over time, therefore information on the risks of flooding in different parts of Sunderland needs to be updated. The latest Level 1 SFRA was published in 2020 to inform the emerging draft A&D Plan. The SFRA provides a comprehensive update to the previous SFRA produced in 2018 on flood risk matters for Sunderland. The latest SFRA considered 69 proposed development sites, 68 residential uses and 1 retail use. The assessment concluded that one of the sites was not recommended for development due to significant surface water flood risk.
- 6.37 The LFRMS identifies the various measures that are either in place or require further action to ensure flood risk is managed. Table 5.2 in the LFRMS sets out potential partnership funding sources for various flood risk measures over the next five-year period. It is estimated that between £2.4 million and £6.1 million may be available in

funding. The LFRMS undertook an exercise to identify the areas in Sunderland where additional flood measures were required. Potential schemes have been identified and are featured in the infrastructure schedule at the end of this document.

# **The Coast and Marine Environment**

- 6.38 The Marine Management Organisation (MMO) is responsible for the marine environment up to the mean high water spring tides mark, and to the tidal extent of rivers and estuaries. Their area of responsibility extends 200 nautical miles out to sea or to the territorial limit. Sunderland City Council's responsibilities extend to the mean low tide point, resulting in an area of coast where there is cross-over in responsibility between SCC and the MMO.
- 6.39 The MMO's delivery functions are: marine conservation management; marine licensing; marine planning; European protected species licensing; fishing vessel licensing; quota and effort management; fisheries byelaws; European maritime and fisheries fund; national infrastructure consenting; pollution prevention and response; harbour orders; advice on local plans; and comments on relevant planning applications.
- 6.40 Activities taking place below the mean high water mark may require a <u>marine licence</u> in accordance with the <u>Marine and Coastal Access Act (MCAA) 2009</u>. Such activities include the construction, alteration or improvement of any works, dredging, or a deposit or removal of a substance or object below the mean high water springs mark or in any tidal river to the extent of the tidal influence. For offshore power-generating stations between 1 and 100 megawatts, applications for consent should be submitted to the MMO (see the Electricity Act 1989 (as amended)). The MMO is also the authority responsible for processing and determining harbour orders in England, and for some ports in Wales, and for granting consent under various local Acts and orders regarding harbours. A wildlife licence is also required for activities that that would affect a UK or European protected marine species.
- 6.41 As the marine planning authority for England the MMO is responsible for preparing marine plans for English inshore and offshore waters. The MMO is in the process of preparing the first iteration of the North East Marine Plan, which includes the inshore and offshore coastal area around Sunderland. Iteration 1 was published for consultation in February 2017. Stakeholder engagement for iteration 2 began on the 29<sup>th</sup> January 2018 and closed on the 29<sup>th</sup> March 2018. Iteration 3 stakeholder engagement began in the Spring of 2019. A draft North East Marine Plan was released for consultation between 14 January 20 April 2020. The MMO is now using the formal representations received to finalise the plans for submission to the Secretary of State for Environment, Food and Rural Affairs (Defra) for consideration for adoption. In

accordance with the Marine and Coastal Access Act (2009), in the absence of an adopted marine plan, the <u>Marine Policy Statement</u> (MPS) must be taken into consideration.

6.42 The CSDP and A&D Plan does not propose any development that will extend into the marine environment; therefore no infrastructure projects are required. Due to the overlapping area of responsibility, the MMO and SCC are working together to ensure a collaborative and harmonious approach to policy development within both plans.

#### Sources of information and additional reading

Sunderland Partnership (November 2010), Green Infrastructure Strategy Framework

Sunderland City Council (2012), Greenspace Audit <a href="http://www.sunderland.gov.uk/index.aspx?articleid=7140">http://www.sunderland.gov.uk/index.aspx?articleid=7140</a>

Sunderland Green Infrastructure Audit (December 2020) https://www.sunderland.gov.uk/article/12801/Allocations-and-Designations-Plan

Green Flag Award Parks http://www.greenflagaward.org/

Local Biodiversity Action Plan http://www.durhambiodiversity.org.uk/

Sunderland City Council (2018) Playing Pitch Plan

https://www.sunderland.gov.uk/media/19334/Sunderland-Playing-Pitch-Plan/pdf/SCCPlayingPitchPlan.pdf?m=637328442913800000

Sunderland City Council (March 2016) Local Flood Risk Management Strategy

https://www.sunderland.gov.uk/media/17760/Local-Flood-Risk-Management-Strategy/pdf/Sunderland LFRMS - Complete - 140316.pdf?m=635935697260170000

Sunderland City Council (December 2020) Level 1 Strategic Flood Risk Assessment <u>https://www.sunderland.gov.uk/article/12801/Allocations-and-Designations-Plan</u>

# 7 Infrastructure Schedule

- 7.1 The schedule on the following pages outlines the infrastructure schemes required to support the growth proposed in the CSDP and the allocations of the draft A&D Plan. The schedule details the infrastructure projects which the Council has a duty to provide and projects that are linked to the delivery of key sites or are strategic in nature.
- 7.2 The infrastructure schedule includes an assessment that indicates the hierarchy of projects upon which achieving the objectives of the CSDP rests:
  - **Essential schemes** are required to facilitate delivery of strategic elements of the plan or facilitate site specific development that is key to the delivery of the plan;
  - **'Desirable and Aspirational' schemes** may require further feasibility work, or be dependent on other triggers being met first, or be long term or aspirational in nature, and so the project is some way from being delivered. Those projects which are 'desirable and aspirational' are not required to deliver the plan.
- 7.3 The schedule will change as on-going projects are completed and new project briefs are developed and funding programmes emerge. Figure 7.1 below summarises the costs and funding required for all infrastructure projects as currently being an estimated £437.9 million to £448.8 million at this point in time (with about £93.78 to £104.28 million considered to be essential for delivery of the plan). The schedule identifies an essential infrastructure funding gap of £20.57 26.07 million, solely attributed to education infrastructure, with an element of unconfirmed gap funding for upgrades to the Strategic Road Network. The Council will work collaboratively with Highways England, the Government and the LEP to seek funding the identified major improvement schemes through future rounds of the Road Investment Strategy or any other appropriate funding streams brought forward by central government.
- 7.4 An additional £66 million is estimated for the on-site infrastructure requirements associated with the International Advanced Manufacturing Park with off-site costs amounting to £440 million to £540 million (see the separate infrastructure schedule in Appendix 1).
- 7.5 As the IDP is a live document, it is expected that further schemes will be added to the Infrastructure Schedule when evidence becomes available to support their inclusion. Examples of schemes may include those within infrastructure categories identified within the chapter titles of this document. For example, green infrastructure, flooding and coastal management, play space and pitch provision, biodiversity, further education and health.

| Infrastructure | Estimated total   | cost of delivery (£m)   |  |
|----------------|---|---|--|
| categories     | Essential   | Essential Funding Gap   | Desirable/<br>Aspirational   |
| Transport      | £68.31-73.31<br>million<br>Plus schemes to<br>increase capacity<br>to SRN, to be<br>estimated in due<br>course. | <b>£TBC</b><br>Costings to be confirmed<br>with Highways England re:<br>increased capacity to SRN in<br>due course. | £344.6 - <sup>-</sup> million<br>Plus estimate of<br>£500,000 per year for<br>Local Cycle Network<br>Development |
| Education      | £25.47 – 30.97<br>million   | £20.57 – 26.07 million  | £0   |
| TOTAL          | £93.78 – 104.28<br>million  | £20.57- 26.07 million   | £344.6million  |

Figure 7.1: Summary of infrastructure needs (Excluding IAMP and SSGA costs)

| Infrastructure                       | Estimated        | total cost of de  | livery (£m)                 |   |
|--------------------------------------|------------------|---|-----------------------------|---|
| categories                           | Essential        | Current<br>funding  | Essential<br>Funding<br>Gap | Notes   |
| Education                            | £8.25<br>million | S106<br>contributions<br>£5.71 million  | £2.54<br>million            | Anticipated that<br>outstanding planning<br>permissions will<br>contribute to funding gap |
| Transport –<br>Bus                   | £891,585         | S106<br>contributions<br>£631,681   | £259,904                    | Anticipated that<br>outstanding planning<br>permissions will<br>contribute to funding gap |
| Play space<br>and pitch<br>provision | £2.41<br>million | S106<br>contributions<br>£1.7 million   | £705,847                    | Anticipated that<br>outstanding planning<br>permissions will<br>contribute to funding gap |
| Biodiversity                         | £1.03<br>million | S106<br>contributions<br>£708,303   | £322,920                    | Anticipated that<br>outstanding planning<br>permissions will<br>contribute to funding gap |
| Green<br>Infrastructure              | £168,000         | S106<br>contributions<br>£102,600   | £65,400                     | Anticipated that<br>outstanding planning<br>permissions will<br>contribute to funding gap |
| Transport –<br>strategic<br>highways | £4.0<br>million  | £1.4 million<br>Growth and<br>Housing fund.<br>£0.5 million<br>SCC<br>£2.1 secured<br>HIF Bud | £O                          | Council secured HIF<br>funding in 2020. No<br>funding gap.                                |

| Transport –<br>Ryhope to<br>Doxford Link<br>Road | £4.96<br>million  | S106<br>contributions<br>£2.9 million | £1.98<br>million | Anticipated that<br>outstanding planning<br>permissions will<br>contribute to funding gap |
|--|-------------------|---------------------------------------|------------------|---|
| Total  | £21.72<br>million | £15.75<br>million                     | £5.88<br>million |   |

Figure 7.2: Summary of infrastructure needs for SSGA

The current version of the Infrastructure Schedule represents a work in progress. It will be updated annually as new information is received and from further discussions with the infrastructure providers.

# **Essential schemes**

| Ref | Туре                  | Policy<br>Link | Project  | Notes   | Indicative<br>Cost | Gap | Potential funding  | Lead<br>organis<br>ation | Indicative<br>phasing  | Priority  | Status   |
|-----|-----------------------|----------------|--|---|--------------------|-----|--|--------------------------|------------------------|-----------|--|
| 1   | Transport<br>Highways | SP10           | Sunderland<br>Strategic<br>Transport Corridor<br>(SSTC3) | Improvements to A1231<br>between junction with<br>St. Michael's Way and<br>Northern Spire. To be<br>developed with Integral<br>Corridor Off Road Cycle<br>Provision (ICORCP)                                    | £61,317,000        | £0  | £40.5m Funding<br>in place (DfT/LEP<br>Local Growth<br>Fund/ Local<br>Transport Fund/<br>SCC Capital<br>Fund)                              | SCC                      | 2019-2021              | Essential | SSTC3 is on site<br>with an<br>estimated<br>completion date<br>December 2021   |
| 8   | Transport<br>Highways | SP10<br>1iv)   | Durham Road<br>(A690) eastbound<br>approach to A19       | Interim widening<br>scheme proposed to<br>satisfy capacity<br>requirements until the<br>end of the Plan period  | £2,000,000         | £0  | Gap costs<br>secured.<br>Programmed<br>Scheme. Growth<br>and Housing Fund<br>bid. (No funding in<br>place as yet)<br>S106<br>contributions | SCC                      | 2019                   | Essential | Currently on site  |
| 15  | Transport<br>Highways | SP1            | Penshaw /<br>Philadelphia /<br>Sedgeletch Link<br>Road   | Open area to residential<br>development and<br>Improve access to the<br>existing industrial and<br>business sites at<br>Sedgeletch, Penshaw<br>and Philadelphia.<br>i) Penshaw (A183) to<br>Philadelphia (A182) | £5-10,000,000      | £0  | No Gap.<br>Developer funded<br>and developer is<br>delivering the<br>scheme.   | SCC                      | Within plan<br>period. | Essential | Outline<br>permission<br>granted for<br>housing<br>development<br>site which<br>requires<br>Penshaw to<br>Philadelphia link<br>road to deliver<br>housing scheme |

| Ref | Туре                  | Policy<br>Link | Project  | Notes  | Indicative<br>Cost | Gap | Potential funding  | Lead<br>organis<br>ation   | Indicative phasing | Priority  | Status                  |
|-----|-----------------------|----------------|--|--|--------------------|-----|--|----------------------------|--------------------|-----------|-------------------------|
| 32  | Transport<br>Highways | SP10           | Changes to lane<br>designations on<br>the northbound off<br>slip to Wessington<br>Way  | Additional SRN scheme<br>improvements to<br>mitigate traffic on the<br>SRN | ТВС                | твс | Highways<br>England/DFT/<br>Transport<br>Fund/SCC<br>Capital/Planning<br>Obligations | Highway<br>England/<br>SCC | Ву 2028            | Essential | Ongoing/<br>Feasibility |
| 33  | Transport<br>Highways | SP10           | Improvement to<br>A19 Wessington<br>Way junction,<br>including upgrade<br>to off slip roads,<br>widening of A1231<br>to east of junction<br>and upgrade to<br>Ferryboat Lane<br>junction | Additional SRN scheme<br>improvements to<br>mitigate traffic on the<br>SRN | ТВС                | TBC | Highways<br>England/DFT/<br>Transport<br>Fund/SCC<br>Capital/Planning<br>Obligations | Highway<br>England/<br>SCC | Ву 2028            | Essential | Ongoing/<br>Feasibility |
| 34  | Transport<br>Highways | SP10           | Improvement to<br>Chester Road<br>junction   | Additional SRN scheme<br>improvements to<br>mitigate traffic on the<br>SRN | ТВС                | твс | Highways<br>England/DFT/<br>Transport<br>Fund/SCC<br>Capital/Planning<br>Obligations | Highway<br>England/<br>SCC | By 2028            | Essential | Ongoing/<br>Feasibility |
| 35  | Transport<br>Highways | SP10           | North and<br>southbound<br>widening of A19<br>between Chester<br>Road and Doxford<br>Park  | Additional SRN scheme<br>improvements to<br>mitigate traffic on the<br>SRN | ТВС                | твс | Highways<br>England/DFT/<br>Transport<br>Fund/SCC<br>Capital/Planning<br>Obligations | Highway<br>England/<br>SCC | By 2028            | Essential | Ongoing/<br>Feasibility |

| Ref | Туре                  | Policy<br>Link | Project  | Notes   | Indicative<br>Cost | Gap | Potential funding  | Lead<br>organis<br>ation   | Indicative<br>phasing | Priority  | Status                  |
|-----|-----------------------|----------------|--|---|--------------------|-----|--|----------------------------|-----------------------|-----------|-------------------------|
|     |                       |                |  |   |                    |     |  |                            |                       |           |                         |
| 36  | Transport<br>Highways | SP10           | Major scheme at<br>Doxford Park<br>junction  | Additional SRN scheme<br>improvements to<br>mitigate traffic on the<br>SRN  | твс                | твс | Highways<br>England/DFT/<br>Transport<br>Fund/SCC<br>Capital/Planning<br>Obligations | Highway<br>England/<br>SCC | By 2028               | Essential | Ongoing/<br>Feasibility |
| 37  | Transport<br>Highways | SP10           | A690 Durham<br>Road - A690<br>Improvement<br>Corridor<br>MOVA/UTMC Bus<br>Strategy                               | LRN highways<br>mitigation schemes to<br>encourage the<br>relocation of local trips<br>onto the LRN to<br>minimise use of the A19<br>corridor between the<br>A19/A1231 and the<br>A19/A690 junctions. | ТВС                | твс | Transforming<br>Cities Fund  | SCC                        | By 2028               | Essential | Ongoing                 |
| 38  | Transport<br>Highways | SP10           | A690 Durham<br>Road -<br>A690/B1286<br>Board Inn<br>Junction (TCF)<br>Traffic Signal<br>Scheme with<br>MOVA/UTMC | LRN highways<br>mitigation schemes to<br>encourage the<br>relocation of local trips<br>onto the LRN to<br>minimise use of the A19<br>corridor between the<br>A19/A1231 and the<br>A19/A690 junctions. | ТВС                | твс | Transforming<br>Cities Fund  | scc                        | By 2028               | Essential | Ongoing                 |

| Ref | Туре       | Policy<br>Link | Project                          | Notes                                      | Indicative<br>Cost | Gap | Potential funding | Lead<br>organis<br>ation | Indicative phasing | Priority  | Status  |
|-----|------------|----------------|----------------------------------|--|--------------------|-----|-------------------|--------------------------|--------------------|-----------|---------|
|     |            |                | A690 Durham                      | LRN highways                               |                    |     |                   |                          |                    |           |         |
|     |            |                | Road - A690                      | mitigation schemes to                      |                    |     |                   |                          |                    |           |         |
|     |            |                | North Moor Lane<br>Junction Bus  | encourage the<br>relocation of local trips |                    |     |                   |                          |                    |           |         |
| 39  |            |                | Priority Junction                | onto the LRN to                            |                    |     |                   |                          |                    |           |         |
| 55  |            |                | with additional                  | minimise use of the A19                    |                    |     |                   |                          |                    |           |         |
|     |            |                | capacity.                        | corridor between the                       |                    |     |                   |                          |                    |           |         |
|     | Transport  |                | (Potential                       | A19/A1231 and the                          |                    |     | Transforming      |                          |                    |           |         |
|     | Highways   | SP10           | signalisation)                   | A19/A690 junctions.                        | TBC                | ТВС | Cities Fund       | SCC                      | By 2028            | Essential | Ongoing |
|     |            |                |                                  | LRN highways                               |                    |     |                   |                          |                    |           |         |
|     |            |                |                                  | mitigation schemes to                      |                    |     |                   |                          |                    |           |         |
|     |            |                | A690 Durham                      | encourage the                              |                    |     |                   |                          |                    |           |         |
| 40  |            |                | Road - A690                      | relocation of local trips                  |                    |     |                   |                          |                    |           |         |
| 40  |            |                | Grindon Lane<br>Junction and Bus | onto the LRN to<br>minimise use of the A19 |                    |     |                   |                          |                    |           |         |
|     |            |                | Gate Traffic                     | corridor between the                       |                    |     |                   |                          |                    |           |         |
|     | Transport  |                | Signal Upgrade                   | A19/A1231 and the                          |                    |     | Transforming      |                          |                    |           |         |
|     | Highways   | SP10           | with MOVA/UTMC                   | A19/A690 junctions.                        | TBC                | ТВС | Cities Fund       | SCC                      | By 2028            | Essential | Ongoing |
|     |            |                |                                  | LRN highways                               |                    |     |                   |                          |                    |           |         |
|     |            |                |                                  | mitigation schemes to                      |                    |     |                   |                          |                    |           |         |
|     |            |                |                                  | encourage the                              |                    |     |                   |                          |                    |           |         |
|     |            |                | A690 Durham                      | relocation of local trips                  |                    |     |                   |                          |                    |           |         |
| 41  |            |                | Road - A690                      | onto the LRN to                            |                    |     |                   |                          |                    |           |         |
|     |            |                | Prospect Junction                | minimise use of the A19                    |                    |     |                   |                          |                    |           |         |
|     | Transport  |                | Traffic Signal<br>Upgrade with   | corridor between the A19/A1231 and the     |                    |     | Transforming      |                          |                    |           |         |
|     | Highways   | SP10           | MOVA/UTMC                        | A19/A690 junctions.                        | твс                | твс | Cities Fund       | SCC                      | By 2028            | Essential | Ongoing |
|     | i ngriwayo |                |                                  |  | 100                |     |                   |                          | 5,2020             | Loochia   |         |

| Ref | Туре                  | Policy<br>Link | Project  | Notes   | Indicative<br>Cost | Gap | Potential funding           | Lead<br>organis<br>ation | Indicative phasing | Priority  | Status  |
|-----|-----------------------|----------------|--|---|--------------------|-----|-----------------------------|--------------------------|--------------------|-----------|---------|
| 42  | Transport<br>Highways | SP10           | B1405 Springwell<br>Road / Holborn<br>Road / European<br>Way - A183 /<br>Springwell Road /<br>Holborn Road<br>Junction<br>Signalisation with<br>MOVA/UTMC and<br>widening scheme | LRN highways<br>mitigation schemes to<br>encourage the<br>relocation of local trips<br>onto the LRN to<br>minimise use of the A19<br>corridor between the<br>A19/A1231 and the<br>A19/A690 junctions. | ТВС                | ТВС | Transforming<br>Cities Fund | SCC                      | By 2023            | Essential | Ongoing |
| 43  | Transport<br>Highways | SP10           | A183 Chester<br>Road - A183<br>Greenwood Road<br>Replace<br>roundabout with<br>Traffic Signals<br>with UTMC/MOVA   | LRN highways<br>mitigation schemes to<br>encourage the<br>relocation of local trips<br>onto the LRN to<br>minimise use of the A19<br>corridor between the<br>A19/A1231 and the<br>A19/A690 junctions. | ТВС                | ТВС | Developer / SCC             | SCC                      | By 2028            | Essential | Ongoing |
| 44  | Transport<br>Highways | SP10           | A183 Chester<br>Road - A183<br>Grindon Lane  | LRN highways<br>mitigation schemes to<br>encourage the<br>relocation of local trips<br>onto the LRN to<br>minimise use of the A19<br>corridor between the<br>A19/A1231 and the<br>A19/A690 junctions. | ТВС                | твс | SCC / LTP                   | SCC                      | By 2028            | Essential | Ongoing |

| Ref | Туре                  | Policy<br>Link | Project   | Notes   | Indicative<br>Cost | Gap | Potential funding             | Lead<br>organis<br>ation        | Indicative<br>phasing | Priority  | Status  |
|-----|-----------------------|----------------|---|---|--------------------|-----|-------------------------------|---------------------------------|-----------------------|-----------|---------|
| 45  | Transport<br>Highways | SP10           | Washington Road<br>/ North Hylton<br>Road -<br>Washington Road<br>/ Hylton Lane                                       | LRN highways<br>mitigation schemes to<br>encourage the<br>relocation of local trips<br>onto the LRN to<br>minimise use of the A19<br>corridor between the<br>A19/A1231 and the<br>A19/A690 junctions. | ТВС                | ТВС | SCC / LTP                     | SCC                             | By 2023               | Essential | Ongoing |
| 46  | Transport<br>Highways | SP10           | Washington Road<br>/ North Hylton<br>Road -<br>Washington Road<br>/ Craigavon Road                                    | LRN highways<br>mitigation schemes to<br>encourage the<br>relocation of local trips<br>onto the LRN to<br>minimise use of the A19<br>corridor between the<br>A19/A1231 and the<br>A19/A690 junctions. | ТВС                | ТВС | SCC / LTP                     | SCC                             | Ву 2023               | Essential | Ongoing |
| 47  | Transport<br>Highways | SP10           | Sunderland<br>Strategic<br>Transport Corridor<br>(SSTC) Phase 4 -<br>A1231 Ferryboat<br>Lane Junction<br>Improvements | LRN highways<br>mitigation schemes to<br>encourage the<br>relocation of local trips<br>onto the LRN to<br>minimise use of the A19<br>corridor between the<br>A19/A1231 and the<br>A19/A690 junctions. | ТВС                | ТВС | Major Road<br>Network Funding | SCC/<br>Highway<br>s<br>England | Ву 2028               | Essential | Ongoing |

| Ref | Туре      | Policy<br>Link | Project  | Notes | Indicative<br>Cost        | Gap                       | Potential funding   | Lead<br>organis<br>ation | Indicative phasing                     | Priority  | Status  |
|-----|-----------|----------------|--|-------|---------------------------|---------------------------|---|--------------------------|--|-----------|---|
|     |           |                |  |       |                           |                           |   |                          |  |           |   |
|     |           |                |  |       |                           |                           |   |                          |  |           |   |
|     |           |                |  |       |                           |                           |   |                          |  |           |   |
| 22  |           |                |  |       |                           |                           |   |                          |  |           |   |
|     | Education | SS7            | North Coalfield<br>Area – Extension<br>to existing primary<br>school to create<br>additional 210<br>places |       | £4,900,000                | £4,900,000                | Current and future<br>S106<br>contributions<br>Basic need | SCC                      | Short term<br>(1-5 years)<br>2018-2023 | Essential | Extension to<br>Newbottle<br>Academy<br>planned for<br>2023 (210<br>places) |
|     | Education | 337            | South Coalfield  |       | 14,900,000                | £4,900,000                | funding   | 300                      | 2010-2023                              | Essential |   |
| 23  | Education | SS7            | Area - Extension<br>to existing primary<br>school to create<br>additional 70<br>places                     |       | £800,000-<br>£1.m         | £800.000-£1m              | Current and future<br>S106<br>contributions               | SCC                      | Short term<br>(1-5 years)<br>2018-2023 | Essential | Delivery of<br>extension in<br>Hetton area<br>expected by<br>2022.          |
| 24  |           |                | Coalfield Area –<br>Extension to<br>existing<br>secondary school<br>to create                              |       |                           |                           |   |                          | Short term                             |           |   |
|     | Education | SS7            | additional 150<br>places   |       | £2,500,000-<br>£4,000,000 | £2,500,000-<br>£4,000,000 | S106<br>contributions                                     | SCC                      | (1-5 years)<br>2018-2023               | Essential |   |
| 25  |           |                | Washington –<br>expansion of<br>existing primary<br>schools in   |       | 27,000,000                | 27,000,000                |   |                          | Medium term                            | Loochud   |   |
|     | Education | SP3            | Washington North<br>(105 places)   |       | £800,000-<br>£1.2m        | £800,000-<br>£1.2m        | S106<br>contributions                                     | SCC                      | (5-10 years)<br>2023-2028              | Essential |   |

| Ref | Туре      | Policy<br>Link | Project   | Notes | Indicative<br>Cost         | Gap                        | Potential funding  | Lead<br>organis<br>ation | Indicative phasing                       | Priority  | Status   |
|-----|-----------|----------------|---|-------|----------------------------|----------------------------|--|--------------------------|--|-----------|--|
| 26  | Education | SP3            | Washington –<br>expansion of<br>existing primary<br>schools in<br>Washington South  |       | £1,370,000                 | £1,370,000                 | S106<br>contributions  | SCC                      | Medium term<br>(5-10 years)<br>2023-2028 | Essential |  |
| 27  | Education | SP3            | Washington –<br>Extension to<br>existing<br>secondary school                        |       | £2,500,000 -<br>£4,000,000 | £2,500,000 -<br>£4,000,000 | S106<br>contributions.<br>Basic need<br>funding                      | SCC                      | Medium term<br>(5-10 years)<br>2023-2028 | Essential |  |
| 28  | Education | SS4            | Sunderland North<br>– expansion of<br>existing primary<br>school in east of<br>area |       | £800,000-<br>£1.2m         | £800.000-£1.2m             | S106<br>contributions  | SCC                      | Medium term<br>(5-10 years)<br>2018-2023 | Essential |  |
| 29  | Education | SS4            | Sunderland North<br>– New 1.5 FE<br>primary school.                                 |       | £4,900,000                 | £0                         | S106<br>contributions,<br>capital funding,<br>basic need<br>funding. | SCC                      | Short term<br>(1-5 years)<br>2018-2023   | Essential | Willow Fields<br>Primary is being<br>rebuilt on the<br>former<br>Maplewood<br>School Site,<br>creating an<br>additional 175<br>primary places.<br>It is<br>programmed for<br>completion in<br>September<br>2022. |
| 30  | Education | SS4            | Sunderland North<br>– Extend existing<br>secondary school                           |       | £2,500,000 -<br>£4,000,000 | £2,500,000 -<br>£4,000,000 | S106<br>contributions  | SCC                      | Short term<br>(1-5 years)<br>2018-2023   | Essential |  |

| Ref | Туре      | Policy<br>Link | Project   | Notes  | Indicative<br>Cost           | Gap                         | Potential funding                               | Lead<br>organis<br>ation | Indicative<br>phasing                    | Priority  | Status |
|-----|-----------|----------------|---|--------|------------------------------|-----------------------------|---|--------------------------|--|-----------|--------|
| 31  | Education | SP5            | Sunderland South<br>– estimated new<br>1/1.5FE primary<br>school required |        | £5,000,000                   | £5,000,000                  | S106<br>Contributions.<br>Basic need<br>funding | SCC                      | Medium term<br>(5-10 years)<br>2023-2028 | Essential |        |
|     |           |                |   | Totals | £93,787,000 –<br>104,287,000 | £20,570,000 –<br>26,070,000 |   |                          |  |           |        |

# **Desirable Schemes**

| Ref | Туре                  | Policy<br>Link | Project  | Notes   | Indicative Cost | Gap         | Potential funding   | Lead<br>organisation | Indicative phasing | Priority  | Status  |
|-----|-----------------------|----------------|--|---|-----------------|-------------|---|----------------------|--------------------|-----------|---|
| 2   | Transport<br>Highways | SP10           | Sunderland<br>Strategic<br>Transport<br>Corridor<br>(SSTC) Phase<br>4 - Wessington<br>Way (A19 to<br>Northern Spire) | Improvements to<br>A1231 between<br>Northern Spire and<br>junction with A19 with<br>ICORCP. Developing<br>interface improvements<br>with Highway's<br>England network.                        | £50,000,000     | £50,000,000 | Submitted funding<br>bid via NECA. S106<br>contributions/external<br>funding.                       | SCC                  | 2025               | Desirable | Awaiting<br>outcome of<br>Major Route<br>Network<br>(MRN) Quick<br>Wins fund                |
| 3   | Transport<br>Highways | SP10           | Sunderland<br>Strategic<br>Transport<br>Corridor SSTC<br>Phase 5 –<br>North Bridge<br>Street to<br>Commercial        | Improvements to<br>A1018 between<br>Wearmouth Bridge and<br>the roundabout<br>junction of Hendon<br>Road with Commercial<br>Road with ICORCP.<br>Proposed single and<br>dual carriageway road | £25,000,000     | £25,000,000 | Programmed<br>Scheme (No funding<br>in place as yet).<br>S106<br>contributions/external<br>funding. | SCC                  | 2030+              | Desirable | If funding is<br>available the<br>Council will<br>seek to<br>progress<br>scheme<br>earlier. |

| Ref | Туре                  | Policy<br>Link | Project                            | Notes  | Indicative Cost | Gap         | Potential funding  | Lead<br>organisation | Indicative phasing  | Priority  | Status                        |
|-----|-----------------------|----------------|------------------------------------|--|-----------------|-------------|--|----------------------|---|-----------|-------------------------------|
|     |                       |                | Road<br>Roundabout                 | linking SSTC / A1018<br>Southern Radial Route<br>with the Port of<br>Sunderland.<br>Improvements would<br>provide direct access<br>between the Port and<br>the national road<br>network (i.e. A19 and<br>A1M). This would<br>contribute towards<br>development of the<br>Port, which is currently<br>constrained by poor<br>standard of existing<br>road access. |                 | Sap         |  | organisation         | phasing   | Thony     |                               |
| 4   | Transport<br>Highways | SP5 &<br>SP10  | City Way<br>(B1286).               | Dualling of B1286<br>providing removal of<br>congestion pinch point<br>at A690/A19 with<br>ICORCP.   | £4,000,000      | £0          | Housing<br>Infrastructure Fund<br>(HIF) secured. S106<br>contributions/external<br>funding                   | SCC                  | 2021  | Desirable | HIF bid<br>successful<br>2020 |
| 6   | Transport<br>Highways |                | Coalfield<br>Regeneration<br>Route | The proposed Coalfield<br>Regeneration Route<br>extends through the<br>Coalfield Area, and is<br>in 3 sections with<br>ICORCP:<br>i) connecting the A182<br>west of Shiney Row<br>with the B1284 at<br>Rainton Bridge<br>(Central Route).<br>ii) Hetton By Pass and<br>Murton Lane   | £60,000,000     | £60,000,000 | No funding in place<br>as yet. £20 million<br>cost per section.<br>S106<br>contributions/external<br>funding | SCC                  | Section 1<br>within<br>Plan<br>Period.<br>Remaining<br>sections<br>outside of<br>the plan<br>period | Desirable |                               |

| Ref | Туре                  | Policy<br>Link | Project  | Notes   | Indicative Cost  | Gap          | Potential funding   | Lead<br>organisation | Indicative<br>phasing                                    | Priority  | Status  |
|-----|-----------------------|----------------|--|---|--|--------------|---|----------------------|--|-----------|---|
|     |                       |                | ,  | Improvements which<br>would link Rainton<br>Bridge to Hetton Lyons<br>at County Durham<br>boundary.   |  |              | <b>_</b>  |                      |  |           |   |
|     |                       |                |  | iii) Complete East<br>Durham Link Road at<br>Hetton Lyons between<br>the B1285 and the A19<br>via the Hawthorn<br>employment site and<br>bypassing Murton<br>Village.   |  |              |   |                      |  |           |   |
| 8   | Transport<br>Highways |                | Durham Road<br>(A690)<br>eastbound<br>approach to<br>A19 | Construction of a free<br>flow filter lane between<br>A690 eastbound<br>approach to junction<br>and northbound entry<br>slip to A19 to<br>accommodate high<br>daily demand of<br>northbound traffic with<br>ICORCP. | £100,000,000   | £100,000,000 | External Funding  | SCC                  | 2035+  | Desirable | Potential RIS<br>2 Highways<br>England<br>scheme  |
| 9   | Transport             | SP10           | Local Cycle<br>Network<br>Development                    | Sunderland has a<br>strong transport policy<br>(LTP, DfT) imperative<br>and political support for<br>the continued<br>development of a local<br>cycle and walking<br>networks across the<br>city .                  | Requires circa<br>£500,000 pa to<br>make<br>substantial<br>progress to the<br>schemes<br>identified. | £500,000     | No funding in place<br>as yet– Potential<br>funding sources from<br>DfT / LTP / developer<br>/ SCC/ Highways<br>England | SCC                  | Short and<br>medium<br>term (1-10<br>years)<br>2018-2028 | Desirable | The project<br>will be<br>embedded in<br>and strongly<br>support the<br>integrated<br>development<br>of transport<br>for<br>Sunderland,<br>and will be<br>linked to a<br>regional cycle<br>network in<br>accordance |

| Ref | Туре                              | Policy<br>Link | Project   | Notes  | Indicative Cost | Gap        | Potential funding                               | Lead<br>organisation | Indicative phasing                                       | Priority  | Status                                |
|-----|-----------------------------------|----------------|---|--|-----------------|------------|---|----------------------|--|-----------|---------------------------------------|
|     |                                   |                |   |  |                 |            |   |                      |  |           | with LTP3<br>policy.                  |
|     |                                   |                |   | A183 Chester Road<br>(SP10 2i)<br>A690 corridor cycle<br>route (SP10 2ii):<br>Eden Vale/Burn Park<br>£0.5m;<br>City to A19 £0.5m;<br>A19-Rainton Bridge<br>£0.5m.(SP10 2ii), | £1,500,000      | £1,500,000 | DfT / LTP / developer<br>/ SCC                  | SCC                  | Short and<br>medium<br>term (1-10<br>years)<br>2018-2028 | Desirable | Necessary to<br>strategic<br>visions. |
| 11  | Transport<br>Cycling              | SP10           | Strategic cycle<br>route transport<br>corridors               | A1018/B1522 corridor<br>cycle route: Ryhope-<br>Toll Bar; Toll Bar-Park<br>Rd; A1018<br>Wheatsheaf-Windmill<br>(SP10 2iv),   | £1,500,000      | £1,500,000 | DfT / LTP / NECA /<br>SCC / developer           | SCC                  | Short and<br>medium<br>term (1-10<br>years)<br>2018-2028 | Desirable | Necessary to<br>strategic<br>visions. |
|     |                                   |                |   | A19 corridor cycle<br>route: South<br>Sunderland Growth<br>Area-Hylton Bridge<br>(SP10 2iii).  | £1,500,000      | £1,500,000 | DfT / LTP / NECA /<br>SCC / Highways<br>England | SCC                  | Short and<br>medium<br>term (1-10<br>years)<br>2018-2028 | Desirable | Necessary to<br>strategic<br>visions. |
| 12  | Transport<br>Cycling &<br>Walking | SP10           | NECA<br>Transport Plan:<br>Cycling &<br>Walking<br>Strategy & | Barnes Park corridor   | £800,000        | £800,000   | NECA-DfT / LTP /<br>SCC                         | SCC                  | Short and<br>medium<br>term (1-10<br>years)<br>2018-2028 | Desirable | Strategic<br>employment/<br>health.   |

| Ref | Туре | Policy<br>Link | Project                | Notes  | Indicative Cost | Gap      | Potential funding                   | Lead<br>organisation | Indicative<br>phasing                                    | Priority  | Status                              |
|-----|------|----------------|------------------------|--|-----------------|----------|-------------------------------------|----------------------|--|-----------|-------------------------------------|
|     |      |                | Implementation<br>Plan | A183 Chester Rd,<br>Penshaw to A19<br>corridor cycle route<br>incl. crossing to<br>Offerton  | £800,000        | £800,000 | NECA-DfT / LTP /<br>SCC             | SCC                  | Short and<br>medium<br>term (1-10<br>years)<br>2018-2028 | Desirable | Strategic<br>employment/<br>health. |
|     |      |                |                        | City Centre Phase 2  | £800,000        | £800,000 | NECA-DfT / LTP /<br>SCC             | SCC                  | Short and<br>medium<br>term (1-10<br>years)<br>2018-2028 | Desirable | Strategic<br>employment/<br>health. |
|     |      |                |                        | Coalfield Employment<br>Connections : (a)<br>B1285 Hetton -<br>NR1/Murton (b)<br>Blind Lane - A182<br>Philadelphia (c)<br>Mulberry way –<br>Burnside (d)<br>Station Ave. – Black<br>Boy Rd | £800.000        | £800.000 | NECA-DfT / LTP /<br>SCC / developer | SCC                  | Short and<br>medium<br>term (1-10<br>years)<br>2018-2028 | Desirable | Strategic<br>employment/<br>health. |

| Ref | Туре                 | Policy<br>Link | Project                                  | Notes  | Indicative Cost                              | Gap  | Potential funding                                       | Lead<br>organisation         | Indicative phasing                                       | Priority  | Status   |
|-----|----------------------|----------------|--|--|--|--|---|------------------------------|--|-----------|--|
| 13  | Transport<br>Cycling | SP10           | Strategic<br>Development<br>Cycle Routes | Strategic and local<br>development across<br>the city will be required<br>to include suitable new<br>and adapted cycle<br>permeability and<br>connections to existing<br>networks as integral<br>development elements.<br>Suitable status may be<br>ped/cycle or bridleway,<br>depending on context.<br>Requisite network<br>growth/change will<br>depend on<br>development location,<br>scale and type.<br>Identified sites include<br>the SSGA, SSTC,<br>IAMP, Groves,<br>Philadelphia,<br>Redburn/Black Boy Rd. | Depends on<br>developments<br>coming forward | Depends on<br>developments<br>coming forward | Developer / Strategic<br>Site 'enabling<br>investment'. | SCC                          | 2018-2033  | Desirable | Strategic<br>equitably<br>accessible<br>city, healthy<br>lifestyle<br>viability, and<br>alleviation of<br>congestion<br>and air quality<br>pressures |
|     |                      |                |  | A19 Herrington<br>accommodation bridge<br>parapet lift to<br>equestrian. HE<br>designed 2018; HE<br>appraisal ongoing as at<br>Sept 2018.  | ТВС  | ТВС  | Highways England<br>(HE)                                | Highways<br>England          | Short and<br>medium<br>term (1-10<br>years)<br>2018-2028 | Desirable | Strategic<br>accessibility /<br>safety   |
|     |                      |                |  | A19 Burdon Road<br>bridge parapet lift to<br>equestrian. HE<br>designed 2018; HE<br>appraisal ongoing as at<br>Sept 2018. Includes<br>associated SCC<br>network development.   | ТВС  | ТВС  | Highways England /<br>SCC                               | Highways<br>England /<br>SCC | Short and<br>medium<br>term (1-10<br>years)<br>2018-2028 | Desirable | Strategic<br>accessibility /<br>safety   |

| Ref | Туре                 | Policy<br>Link | Project   | Notes   | Indicative Cost | Gap        | Potential funding                      | Lead<br>organisation         | Indicative<br>phasing  | Priority  | Status  |
|-----|----------------------|----------------|---|---|-----------------|------------|--|------------------------------|--|-----------|---|
|     |                      |                |   | Cox Green footbridge<br>replacement with<br>cycle/equestrian bridge | £700,000        | £700,000   | DfT / NECA / SCC                       | SCC                          | Short and<br>medium<br>term (1-10<br>years)<br>2018-2028     | Desirable | Strategic<br>accessibility  |
| 14  | Transport<br>Cycling | SP10           | NECA Cycling<br>& Walking<br>Strategy &<br>Implementation<br>Plan | Hylton A19 Bridge<br>widening/ramps / cycle<br>/bridleway link      | £4,200,000      | £4,200,000 | DfT/ Highways<br>England /<br>NECA/SCC | Highways<br>England /<br>SCC | Medium to<br>long term<br>(6-15<br>years)<br>2023<br>onwards | Desirable | Necessary to<br>strategic<br>employment<br>access,<br>healthy living<br>and rural<br>economy. |

## Aspirational Schemes

| Ref | Туре                  | Policy<br>Link | Project                             | Notes   | Indicative<br>Cost | Gap         | Potential funding  | Lead<br>organisation | Indicative phasing   | Priority     | Status  |
|-----|-----------------------|----------------|-------------------------------------|---|--------------------|-------------|--|----------------------|--|--------------|---|
| 7   | Transport<br>Highways | SP10<br>2ii)   | A690 Durham<br>Road<br>Improvements | The A690<br>Durham Road<br>is a major road<br>corridor<br>providing a key<br>access route to<br>the city centre<br>and connecting<br>Sunderland to<br>the A19, and to<br>the A19, and to<br>the A1 (M) in<br>County<br>Durham.Aim is<br>to upgrade the<br>A690 to an<br>"Express Way",<br>providing grade<br>separated<br>junctions and<br>additional<br>safety<br>improvements<br>to improve<br>journey times,<br>reliability and<br>reduce junction<br>delays with<br>ICORCP. | £30,000,000        | £30,000,000 | No funding in place<br>as yet. S106<br>contributions/external<br>funding | SCC                  | 2035+  | Aspirational | Further<br>feasibility/<br>design work<br>required. |
| 17  | Transport<br>Rail     | ST1            | Sunderland<br>Station               | Southern<br>Concourse<br>redevelopment  | £13,000,000        | £6,000,000  | Programmed scheme.   | Network Rail         | Short and<br>medium<br>term (1-10<br>years)<br>2018-<br>2028 | Aspirational |   |

| Ref | Туре              | Policy<br>Link       | Project   | Notes  | Indicative<br>Cost | Gap         | Potential funding             | Lead<br>organisation      | Indicative<br>phasing  | Priority     | Status |
|-----|-------------------|----------------------|---|--|--------------------|-------------|-------------------------------|---------------------------|--|--------------|--------|
|     |                   |                      |   | Comprehensive<br>Station<br>Redevelopment<br>scheme being<br>progressed  | £50,000,000        | £44,000,000 | Programmed scheme.            | External                  | Short and<br>medium<br>term (1-10<br>years)<br>2018-<br>2028 | Aspirational |        |
| 18  | Transport<br>Rail | SP10<br>(4)          | Re-opening of<br>the Leamside<br>Line                           | Transport Plan<br>for the North<br>East identifies<br>partial<br>reopening by<br>2029, with<br>remaining line<br>re-opended by<br>2035 | твс                | ТВС         | No funding in place<br>as yet | Network Rail<br>and Nexus | ТВС  | Aspirational | -      |
| 19  | Transport         | SP10<br>(4)          | Metro - South<br>Hylton to<br>Penshaw                           | Nexus - Metro<br>extension.<br>Opportunities<br>to connect to<br>Leamside Line<br>to create a<br>Washington<br>Loop                    | твс                | ТВС         | No funding in place<br>as yet | Nexus                     | ТВС  | Aspirational | -      |
| 20  | Transport<br>Rail | SP10<br>(4) &<br>ST4 | Metro<br>reinvigoration<br>Phase 3:<br>Doxford<br>International | Transport Plan<br>for the North<br>East identifies<br>Scheme<br>requires further<br>feasibility work<br>to establish<br>costs.         | ТВС                | твс         | No funding in place<br>as yet | Nexus                     | ТВС  | Aspirational | -      |
|     | Transport<br>Rail | ST4                  | Station:<br>Washington<br>North                                 | Scheme<br>requires further<br>feasibility work.  | ТВС                | ТВС         | No funding in place<br>as yet | SCC                       | ТВС  | Aspirational | -      |

| Ref | Туре                      | Policy<br>Link | Project                             | Notes   | Indicative<br>Cost | Gap | Potential funding             | Lead<br>organisation | Indicative phasing | Priority     | Status |
|-----|---------------------------|----------------|-------------------------------------|---|--------------------|-----|-------------------------------|----------------------|--------------------|--------------|--------|
|     | Transport                 | ST4            | Station:<br>Washington              | Scheme<br>requires further<br>feasibility work. | твс                | TRO | No funding in place<br>as yet | SCC                  | ТВС                | Accientional |        |
|     | Rail<br>Transport<br>Rail | ST4            | East<br>Station:<br>Ryhope          | Scheme<br>requires further<br>feasibility work. | TBC                | ТВС | No funding in place<br>as yet | SCC                  | ТВС                | Aspirational |        |
|     | Transport                 | ST4            | Station:<br>Doxford Park            | Scheme<br>requires further<br>feasibility work. | TBC                | ТВС | No funding in place<br>as yet | SCC                  | ТВС                | Aspirational | -      |
|     | Transport<br>Rail         | ST5            | Park & Ride:<br>Washington<br>North | Scheme<br>requires further<br>feasibility work. | ТВС                | твс | No funding in place<br>as yet | SCC                  | ТВС                | Aspirational | -      |
|     | Transport<br>Rail         | ST5            | Park & Ride:<br>Washington<br>East  | Scheme<br>requires further<br>feasibility work. | ТВС                | твс | No funding in place<br>as yet | SCC                  | ТВС                | Aspirational | -      |
|     | Transport<br>Rail         | ST5            | Park & Ride:<br>Ryhope              | Scheme<br>requires further<br>feasibility work. | ТВС                | ТВС | No funding in place<br>as yet | SCC                  | ТВС                | Aspirational | _      |
|     | Transport<br>Rail         | ST%            | Park & Ride:<br>Doxford Park        | Scheme<br>requires further<br>feasibility work. | ТВС                | ТВС | No funding in place<br>as yet | SCC                  | ТВС                | Aspirational | -      |

## Appendix 1: International Advanced Manufacturing Park (IAMP) Infrastructure Schedule

| Ref | Infrastructure   | Indicative Cost | Funding<br>Mechanism <sup>30</sup>  | Delivery Body    | Delivery Phasing   |
|-----|--|-----------------|---|------------------|--|
| 1   | Strategic highway<br>network – improvements<br>to the A19 at the Testos<br>junction and at the<br>Downhill junction.   | £140m           | Central Government  | Highways England | Started on site early<br>2019Construction<br>expected to complete<br>2021. |
| 2   | Dualling of the A1290;<br>spine roads (into the<br>northern area, roads in<br>the eastern part of IAMP<br>and connections to the<br>Nissan factory); new<br>road bridge over the<br>A19; and River Don<br>bridge | £33m            | Central Government<br>via Local Growth<br>Fund; Sunderland<br>City Council and<br>South Tyneside<br>Council | IAMP LLP         | Start on site 2018,<br>implementation over<br>a two year period            |
| 3   | Site drainage – foul<br>drainage outfalls; storm<br>water attenuation<br>measures (balancing<br>pnds);internal foul and<br>storm water sewers;and  | £8m             | Central Government<br>via Local Growth<br>Fund; Sunderland<br>City Council and<br>South Tyneside<br>Council | IAMP LLP         | Start on site 2018,<br>implementation over<br>a two year period            |

<sup>&</sup>lt;sup>30</sup> The Councils have secured £92m of funding for the delivery of IAMP. The table show costs in the order of £66m for on-site infrastructure and mitigation (rows 2 to 5). The balance of £26m is attributed to other project costs including land acquisition, professional fees, marketing, consultation and consenting costs.

|   | new culverted land drains.  |           |   |                   |  |
|---|---|-----------|---|-------------------|--|
| 4 | Landscape works and<br>ecological mitigation –<br>landscape buffer<br>alongside the A19;<br>ecological/environmental<br>zone; Protected species<br>mitigation.  | £5.1m     | Central Government<br>via Local Growth<br>Fund; Sunderland<br>City Council and<br>South Tyneside<br>Council | IAMP LLP          | Start on site 2018,<br>implementation over<br>a two year period              |
| 5 | Utility provision –<br>upgrade to HV<br>network/new primary<br>substation; gas supply,<br>water provision,<br>telecommunications.   | £20.1m    | Central Government<br>via Local Growth<br>Fund; Sunderland<br>City Council and<br>South Tyneside<br>Council | IAMP LLP          | Start on site 2018,<br>implementation over<br>a two year period              |
| 6 | Development plot<br>infrastructure –<br>associated with the<br>construction of<br>floorspace and internal<br>site roads within the<br>development plots, such<br>as plot drainage,<br>landscaping, estate<br>roads and the buildings. | £300-400m | IAMP LLP and<br>Developer Partner   | Developer Partner | Start on site 2018,<br>implementation over<br>a ten – fifteen year<br>period |

The Councils have secured £92m of funding for the delivery of IAMP. The table above show costs in the order of £66m (rows 2 to 5) for on-site infrastructure and mitigation. The balance of £26m is attributed to other project costs including land acquisition, professional fees, marketing, consultation and consenting costs.

| Funding source   | Amount | Commentary  |
|--|--------|---|
| Local Growth Fund  | £42.2m | Approved by Government in January 2017.   |
| City Deal  | £5m    | Approved by Government in 2014 – project development, feasibility and land acquisitions   |
| Sunderland City Council<br>and South Tyneside<br>Council | 22.4m  | Borrowing to support project delivery. Allocated within both Councils<br>Capital Programme for 2017/18 onwards, approved by both Full Councils. |
| Sunderland City Council<br>and South Tyneside<br>Council | 22.4m  | Capital contribution via Enterprise Zone funding mechanism, to be underwritten by Sunderland and South Tyneside Councils.                       |
| Total  | £92m   |   |

## **Appendix 2: South Sunderland Growth Area**

| Ref | Туре                                 | Policy<br>Link | Project  | Notes        | Indicative<br>Cost | Gap (as at<br>December<br>2018) | Potential<br>funding (as<br>at December<br>2018)                                 | Lead<br>organisation              | Indicative<br>phasing                         | Priority  | Status |
|-----|--------------------------------------|----------------|--|--------------|--------------------|---------------------------------|--|-----------------------------------|---|-----------|--------|
|     | Education - primary                  | SSGA           | Extension of 2 existing schools  | See SSGA IDS | £2,000,000         |                                 | Developer<br>S106<br>contributions<br>Current<br>amount of<br>£5,710,000         | SCC                               | Short term (1-5 years)                        | Essential |        |
|     | Education -<br>primary               | SSGA           | New 1.5 form entry school  | See SSGA IDS | £6,250,000         | £2,540,000                      |  | SCC                               | Medium and<br>long term (6-15<br>years)       | Essential |        |
|     | Transport -<br>bus                   | SSGA           | It will be necessary to<br>seek a developer<br>contribution to provide a<br>'pump priming' bus<br>service on each of the<br>individual developments<br>forming SSGA in<br>advance of the growth<br>area developing<br>sufficient 'critical mass'<br>in terms of population<br>and infrastructure | See SSGA IDS | £891,585           | £259,904                        | Developer<br>S106<br>contributions<br>Current<br>amount of<br>S106<br>£631,681   | Nexus and<br>Bus<br>operators/scc | Short - long term<br>(12 years<br>indicative) | Essential |        |
|     | Play space<br>and Pitch<br>Provision | SSGA           | 4 play parks, wheeled<br>play space, 3G pitch,<br>grass pitch and changing<br>accommodation.   | See SSGA IDS | £2,415,904         | £705,847                        | Developer<br>S106<br>contributions<br>Current<br>amount of<br>S106<br>£1,710,057 | SCC                               | Medium -long                                  | Essential |        |

| Ref | Туре   | Policy<br>Link | Project  | Notes        | Indicative<br>Cost | Gap (as at<br>December<br>2018) | Potential<br>funding (as<br>at December<br>2018)                                   | Lead<br>organisation | Indicative<br>phasing                     | Priority  | Status                              |
|-----|--|----------------|--|--------------|--------------------|---------------------------------|--|----------------------|---|-----------|-------------------------------------|
|     | Biodiversity                                     | SSGA           | Biodiversity<br>enhancements, variety of<br>projects   | See SSGA IDS | £1,031,223         | £322,920                        | Developer<br>S106<br>contributions<br>Current<br>amount of<br>S106<br>£708,303     |                      | Throughout<br>duration of<br>development. | Essential |                                     |
|     | Green<br>Infrastructure                          | SSGA           | Allotment provision will<br>be requested at 15 plots<br>per 1,000 households.<br>Therefore, 42 plots will<br>be required as a<br>consequence of the<br>proposed developments<br>at SSGA.   | See SSGA IDS | £168,000           | £65,400                         | Developer<br>S106<br>contributions<br>Current<br>amount of<br>S106<br>£102,600     | SCC                  | Short –long                               | Essential |                                     |
|     | Transport -<br>strategic<br>highways             | SSGA           | Pinch point works on the A690/ A19 junction  | See SSGA IDS | £4,000,000         | £2,100,000                      | £1.4m funding<br>secured<br>through<br>Growth and<br>Housing<br>Fund.<br>£0.5m SCC | SCC                  | Short term 1-5<br>years                   | Essential | Further<br>design work<br>required. |
|     | Transport -<br>Ryhope to<br>Doxford Link<br>Road | SSGA           | Each developer will<br>facilitate the delivery of<br>the link road as part of<br>the respective schemes.<br>This leaves a section of<br>the road link between the<br>developer's land<br>between north of Burdon<br>Lane and Cherry<br>Knowle. Additional<br>funding for this section is<br>requ | See SSGA IDS | £4,965,900         | £1,988,969                      | Developer<br>S106<br>contributions<br>Current<br>amount of<br>S106<br>£2,976,931   | SCC                  | Short term 1-5<br>years                   | Essential |                                     |

## **Appendix 3: Infrastructure Stakeholders**

The following is a list of organisations involved in the plan making process, in relation to the provision of infrastructure.

1. Sunderland Council Infrastructure Delivery Plan Working Group

| Name                        | Department/ Section          |  |  |  |  |
|-----------------------------|------------------------------|--|--|--|--|
| Trina Murphy                | Museums & Culture            |  |  |  |  |
| Victoria French             | Parks, open spaces, leisure  |  |  |  |  |
| lan Richardson              | sports grounds               |  |  |  |  |
| Alan Rowan                  | Education                    |  |  |  |  |
| Allison Clarke/ Marie Brett | Libraries                    |  |  |  |  |
| Colin Curtis                | Waste                        |  |  |  |  |
| Mark Jackson                | Infrastructure & Transport   |  |  |  |  |
| Paul Lewins/ David Marshall | Transportation               |  |  |  |  |
| Andrew Bewick               | Ecology                      |  |  |  |  |
| Tim Ducker                  | Public Rights of Way/Cycling |  |  |  |  |
| Julie Parker-Walton         | Health                       |  |  |  |  |
| Stephanie Rose              | Further Education            |  |  |  |  |
| Paul Armin                  | Drainage                     |  |  |  |  |
| Andrew Perkin               | Renewable Energy             |  |  |  |  |
| Andrew Atkinson             | Renewable Energy             |  |  |  |  |
| David Gustard               | Property Services            |  |  |  |  |
| Linzi Milley                | Regeneration                 |  |  |  |  |

2. Other organisations have also contributed information in the development of the IDP and key contacts are listed below.

| Organisation                          | Name                | Role   |  |  |  |  |
|---------------------------------------|---------------------|--|--|--|--|--|
| Nexus                                 | Gordon Harrison     | Business Development Manager                               |  |  |  |  |
| Network Rail                          | Ed Dunn             |  |  |  |  |  |
| Port of Sunderland                    | Matthew Hunt        | Port Director  |  |  |  |  |
|                                       | Captain Kevin Ullah | Harbour Master   |  |  |  |  |
| Highways England                      | Mark Goodwill       |  |  |  |  |  |
| Northern Powergrid                    | Alison Johnson      | Design Engineer  |  |  |  |  |
| Northern Gas Network                  | N/A                 | Northern Gas Network Validation and Stakeholder Teams      |  |  |  |  |
| BT (broadband)                        | Dave Calvert        |  |  |  |  |  |
| O2 and Vodafone (CTIL)                | Eamon Hansberry     | Regional Community and Planning Specialist -<br>North East |  |  |  |  |
| EE (now part of BT)                   | Atul Roy            | Senior Manager Strategy                                    |  |  |  |  |
| Northumbrian Water Limited            | Katherine Dobson    |  |  |  |  |  |
| Marine Management Organisation        | Zoe Mackay          | Marine Planner (North East)                                |  |  |  |  |
| Environment Agency                    | James Hudson        | Senior Planning Advisor                                    |  |  |  |  |
| Sunderland Public Health              | Gerry Taylor        | Director of Public Health                                  |  |  |  |  |
| University of Sunderland              | Suzanne Todd        | Property Management Surveyor                               |  |  |  |  |
| Tyne and Wear Fire and Rescue Service | lan Cuskin          | District Officer Sunderland District                       |  |  |  |  |
| North East Ambulance Service          | Claire Jobling      |  |  |  |  |  |
| Community Centres                     | Vivienne Metcalfe   | Area Community Development Lead (North)                    |  |  |  |  |



